



1 in = 400 ft



Legend



Proposed Transmission Line



Property Boundary



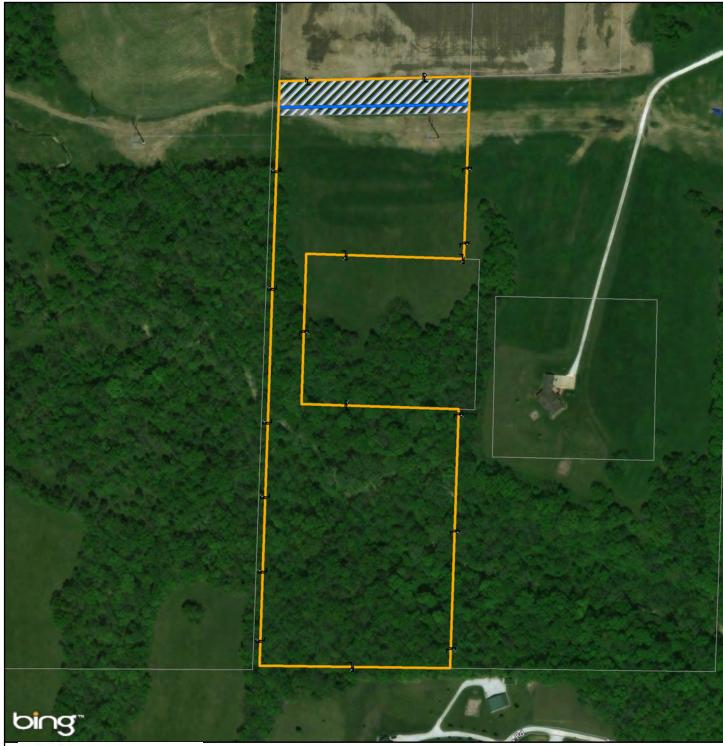
Adjacent Property Boundaries

Proposed Easement

Provided for general discussion purposes only.
This is not a survey product.
This should not be used for authoritative definition of legal boundary, or property title.

Tract No.: MO-MA-001.100.500

Dale Wesley Jones





1 in = 300 ft



Legend



Proposed Transmission Line



Property Boundary Adjacent Property Boundaries

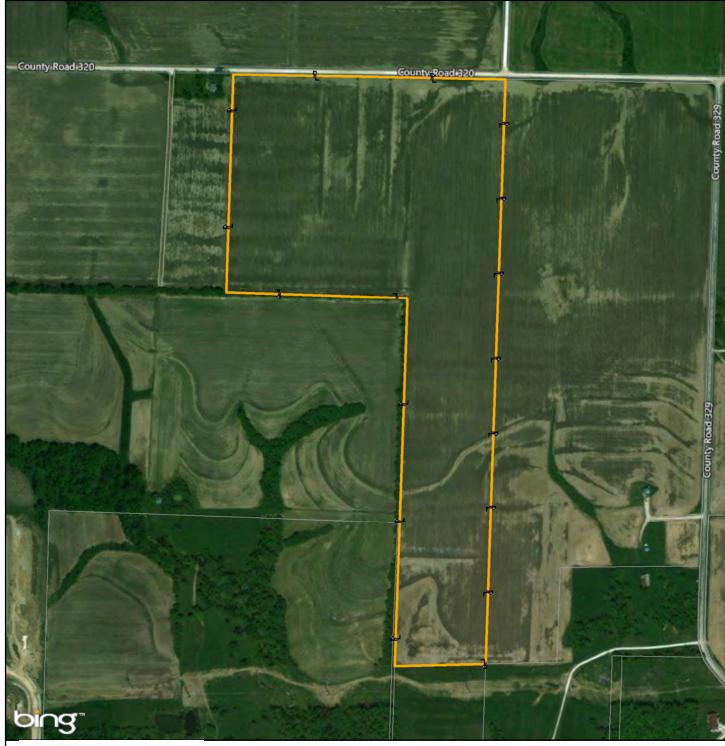


Proposed Easement

Provided for general discussion purposes only.
This is not a survey product.
This should not be used for authoritative definition of legal boundary, or property title.

Tract No.: MO-MA-001.100.505

Josh D. Wilson





1 in = 600 ft



Legend



Proposed Transmission Line



Property Boundary Adjacent Property Boundaries



Proposed Easement

Provided for general discussion purposes only.
This is not a survey product.
This should not be used for authoritative definition of legal boundary, or property title.

Tract No.: MO-MA-400.000

Charles B. Keller IV





1 in = 400 ft



Legend



Proposed Transmission Line



Property Boundary Adjacent Property Boundaries

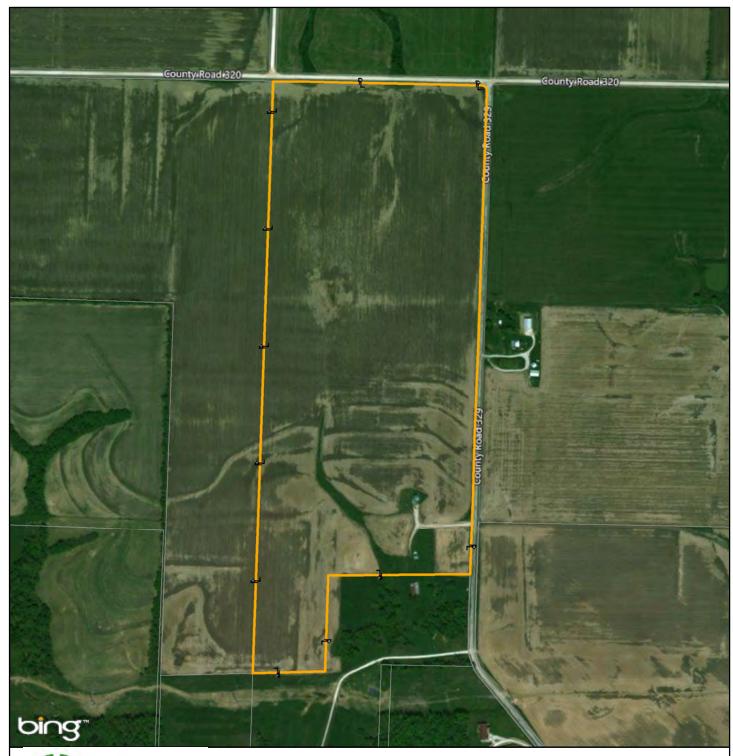


Proposed Easement

Provided for general discussion purposes only.
This is not a survey product.
This should not be used for authoritative definition of legal boundary, or property title.

Tract No.: MO-MA-001.100.510

Josh D. Wilson





1 in = 600 ft



Legend



Proposed Transmission Line



Adjacent Property Boundaries



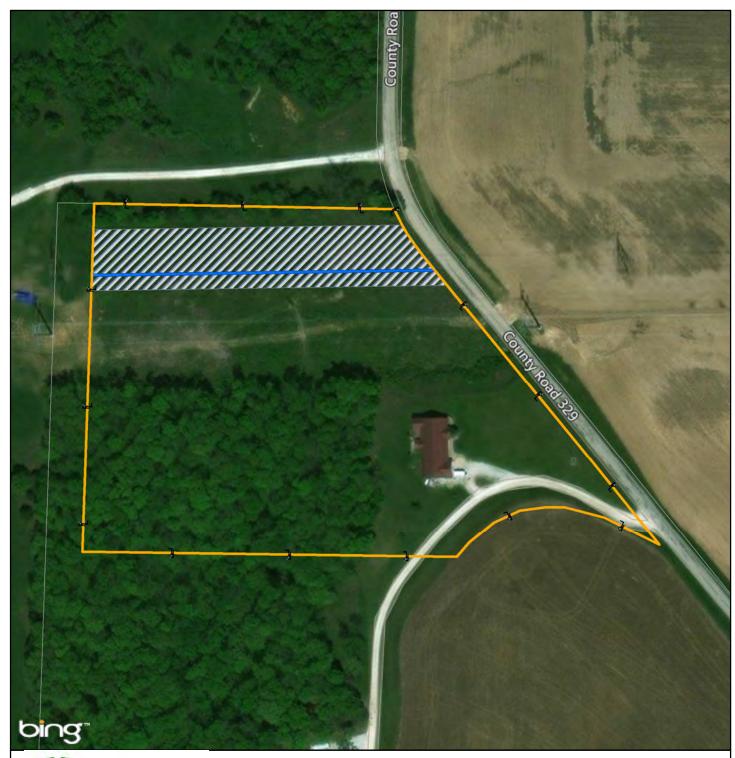
Proposed Easement

Property Boundary

Provided for general discussion purposes only.
This is not a survey product.
This should not be used for authoritative definition of legal boundary, or property title.

Tract No.: MO-MA-401.000

Charles B. Keller IV





1 in = 200 ft



Legend



Proposed Transmission Line



Property Boundary Adjacent Property Boundaries



Proposed Easement

Provided for general discussion purposes only.
This is not a survey product.
This should not be used for authoritative definition of legal boundary, or property title. Tract No.: MO-MA-001.100.515

Ameren Transmission Company of Illinois





1 in = 900 ft



Legend



Proposed Transmission Line



Adjacent Property Boundaries



Proposed Easement

Property Boundary

Provided for general discussion purposes only.
This is not a survey product.
This should not be used for authoritative definition of legal boundary, or property title.

Tract No.: MO-MA-403.000

Caroline L. Keller





1 in = 400 ft



Legend



Proposed Transmission Line



Adjacent Property Boundaries



Proposed Easement

Property Boundary

Provided for general discussion purposes only.
This is not a survey product.
This should not be used for authoritative definition of legal boundary, or property title.

Tract No.: MO-MA-001.100.520

Carol A. Peiter





1 in = 200 ft



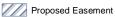
Legend



Proposed Transmission Line



Property Boundary



Adjacent Property Boundaries

Provided for general discussion purposes only.
This is not a survey product.
This should not be used for authoritative definition of legal boundary, or property title. Tract No.: MO-MA-001.100.525

Caroline L. Keller Trust





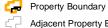
1 in = 400 ft



Legend



Proposed Transmission Line



Adjacent Property Boundaries



Proposed Easement

Provided for general discussion purposes only.
This is not a survey product.
This should not be used for authoritative definition of legal boundary, or property title. Tract No.: MO-MA-001.100.530

Associated Electric Cooperative, Inc.





1 in = 400 ft



Legend



Proposed Transmission Line



Adjacent Property Boundaries



Proposed Easement

Property Boundary

Provided for general discussion purposes only.
This is not a survey product.
This should not be used for authoritative definition of legal boundary, or property title.

Tract No.: MO-MA-406.000

Mary C. Kuntemeyer





1 in = 900 ft



Legend



Proposed Transmission Line



Adjacent Property Boundaries

Proposed Easement

Property Boundary

Provided for general discussion purposes only. This is not a survey product. This should not be used for authoritative definition of legal boundary, or property title. Tract No.: **MO-MA-407.000**

Kiefaber Family LLC, a Missouri Limited Liability Company





1 in = 400 ft



Legend



Proposed Transmission Line



Property Boundary Adjacent Property Boundaries



Proposed Easement

Provided for general discussion purposes only.
This is not a survey product.
This should not be used for authoritative definition of legal boundary, or property title.

Tract No.: MO-MA-408.000

Mary Katherine Myers





1 in = 400 ft



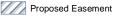
Legend



Proposed Transmission Line



Property Boundary



Adjacent Property Boundaries

Provided for general discussion purposes only.
This is not a survey product.
This should not be used for authoritative definition of legal boundary, or property title.

Tract No.: MO-MA-409.000

Christina N. Lovelace






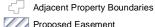
1 in = 200 ft



Legend



Property Boundary



Proposed Easement

Provided for general discussion purposes only. This is not a survey product. This should not be used for authoritative definition of legal boundary, or property title. Tract No.: MO-MA-410.000

Robert L. Goodwin





1 in = 500 ft



Legend



Proposed Transmission Line

Adjacent Property Boundaries



Property Boundary



Proposed Easement

Provided for general discussion purposes only. This is not a survey product. This should not be used for authoritative definition of legal boundary, or property title. Tract No.: MO-MA-411.000

Roger Lee Myers and Carol Ann Myers Joint Family Trust dated April 2, 2015





1 in = 500 ft



Legend



Proposed Transmission Line



Adjacent Property Boundaries



Proposed Easement

Property Boundary

Provided for general discussion purposes only.
This is not a survey product.
This should not be used for authoritative definition of legal boundary, or property title.

Tract No.: MO-MA-412.000

Triplett Enterprises, Inc.





1 in = 500 ft



Legend



Proposed Transmission Line



Property Boundary Adjacent Property Boundaries

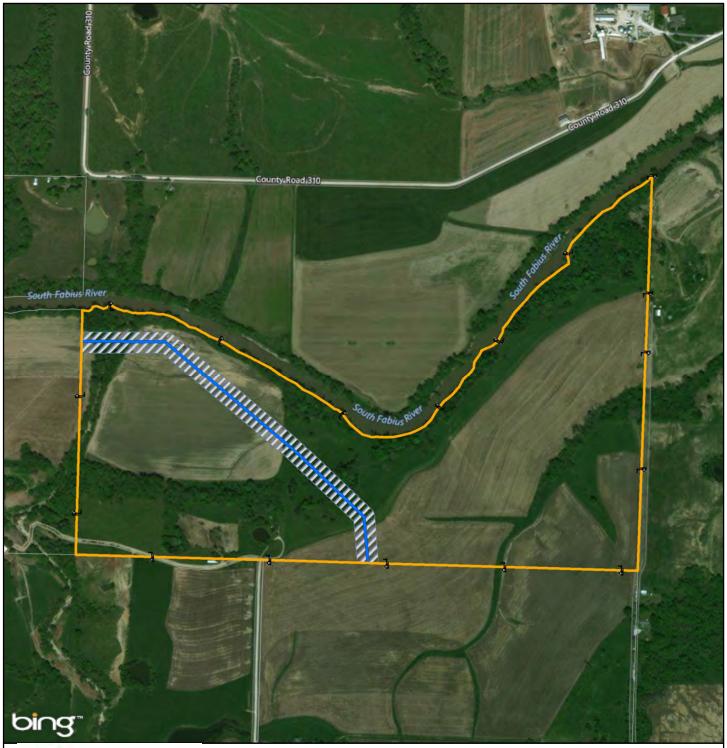


Proposed Easement

Provided for general discussion purposes only.
This is not a survey product.
This should not be used for authoritative definition of legal boundary, or property title.

Tract No.: MO-MA-413.000

Jack Triplett





1 in = 700 ft



Legend



Proposed Transmission Line



Property Boundary Adjacent Property Boundaries

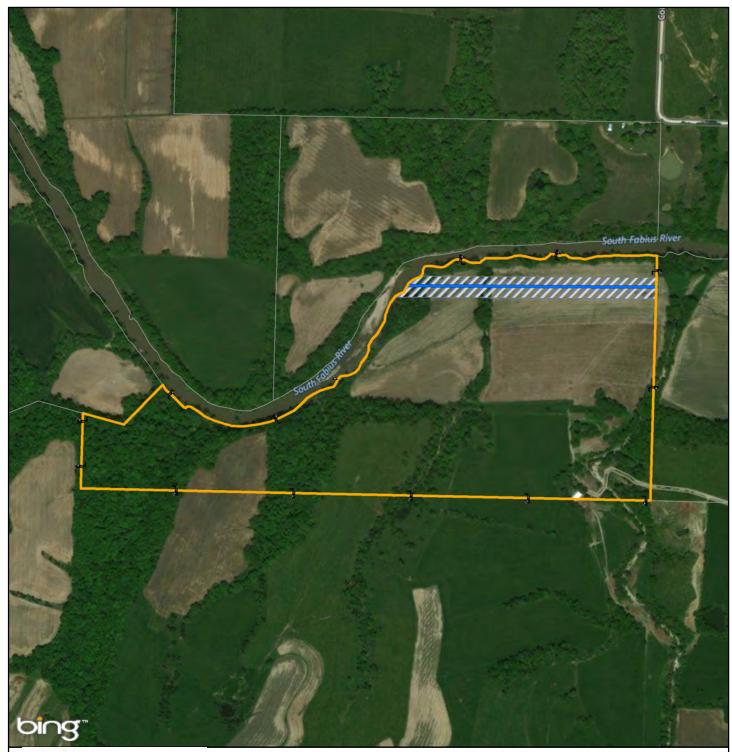


Proposed Easement

Provided for general discussion purposes only.
This is not a survey product.
This should not be used for authoritative definition of legal boundary, or property title. Tract No.:

MO-MA-414.000

Jack Triplett






1 in = 700 ft



Legend



Proposed Transmission Line



Adjacent Property Boundaries



Proposed Easement

Provided for general discussion purposes only.
This is not a survey product.
This should not be used for authoritative definition of legal boundary, or property title.

Tract No.:

MO-MA-415.000

Mary Triplett





1 in = 500 ft



Legend



Proposed Transmission Line



Adjacent Property Boundaries



Proposed Easement

Property Boundary

Provided for general discussion purposes only.
This is not a survey product.
This should not be used for authoritative definition of legal boundary, or property title.

Tract No.: MO-MA-416.000

Maurice Knueppel





1 in = 600 ft



Legend



Proposed Transmission Line



Adjacent Property Boundaries



Proposed Easement

Property Boundary

Provided for general discussion purposes only.
This is not a survey product.
This should not be used for authoritative definition of legal boundary, or property title.

Tract No.:

MO-MA-417.000

Jack R. Sharkey





1 in = 400 ft



Legend



Proposed Transmission Line



Property Boundary



Adjacent Property Boundaries

Proposed Easement

Provided for general discussion purposes only. This is not a survey product. This should not be used for authoritative definition of legal boundary, or property title. Tract No.: MO-MA-418.000

The L&S Bimson Trust of March 1, 1997





1 in = 400 ft



Legend



Proposed Transmission Line



Property Boundary Adjacent Property Boundaries



Proposed Easement

Provided for general discussion purposes only. This is not a survey product. This should not be used for authoritative definition of legal boundary, or property title. Tract No.: MO-MA-419.000

The Bypass Trust under the Living Trust Agreement named and known as the "L & S Bimson Trust of 3-1-97" Exhibit B-24






1 in = 700 ft



Legend



Proposed Transmission Line



Adjacent Property Boundaries



Proposed Easement

Provided for general discussion purposes only. This is not a survey product. This should not be used for authoritative definition of legal boundary, or property title. Tract No.: MO-MA-420.000

The Bypass Trust under the Living Trust Agreement named and known as the "L & S Bimson Trust of 3-1-97" Exhibit B-25





1 in = 400 ft



Legend



Proposed Transmission Line



Property Boundary Adjacent Property Boundaries



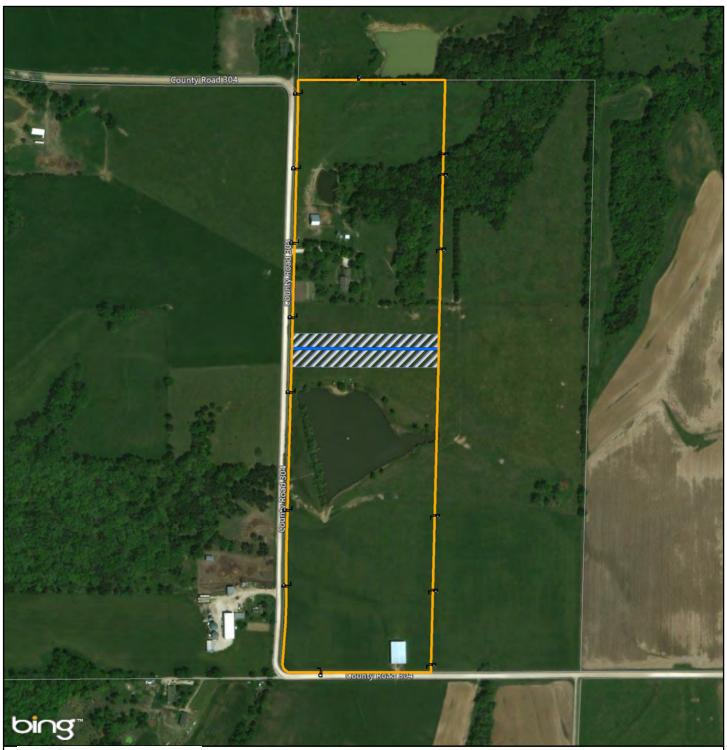
Proposed Easement

Provided for general discussion purposes only.
This is not a survey product.
This should not be used for authoritative definition of legal boundary, or property title.

Tract No.:

MO-MA-421.000

Jack R. Sharkey





1 in = 400 ft



Legend

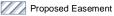


Proposed Transmission Line



Adjacent Property Boundaries

Property Boundary



Provided for general discussion purposes only.
This is not a survey product.
This should not be used for authoritative definition of legal boundary, or property title.

Tract No.: MO-MA-422.000

Jack R. Sharkey





1 in = 400 ft



Legend



Proposed Transmission Line



Adjacent Property Boundaries

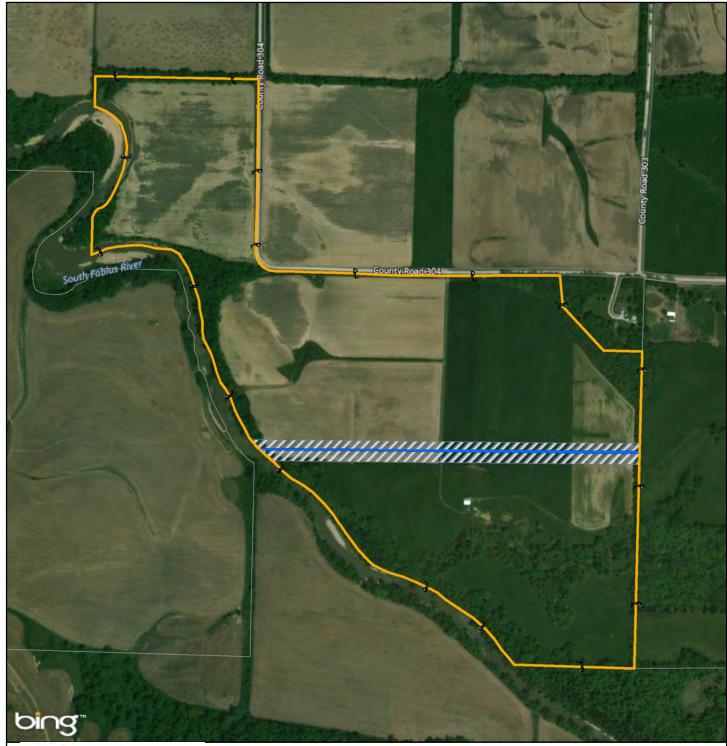


Proposed Easement

Property Boundary

Provided for general discussion purposes only.
This is not a survey product.
This should not be used for authoritative definition of legal boundary, or property title. Tract No.: MO-MA-423.000

Jack R. Sharkey





1 in = 700 ft



Legend



Proposed Transmission Line



Property Boundary Adjacent Property Boundaries

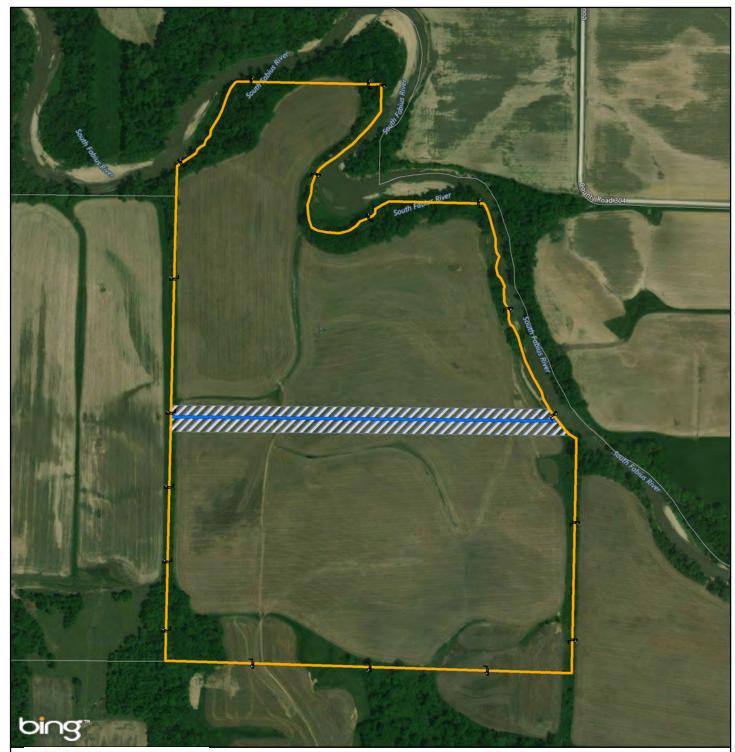


Proposed Easement

Provided for general discussion purposes only.
This is not a survey product.
This should not be used for authoritative definition of legal boundary, or property title.

Tract No.: MO-MA-424.000

Michael Lee Blickhan

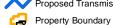




1 in = 500 ft



Legend



Proposed Transmission Line



Adjacent Property Boundaries



Proposed Easement

Provided for general discussion purposes only.
This is not a survey product.
This should not be used for authoritative definition of legal boundary, or property title.

Tract No.:

MO-MA-425.000

Hopson I, LLC





1 in = 400 ft



Legend



Proposed Transmission Line



Adjacent Property Boundaries



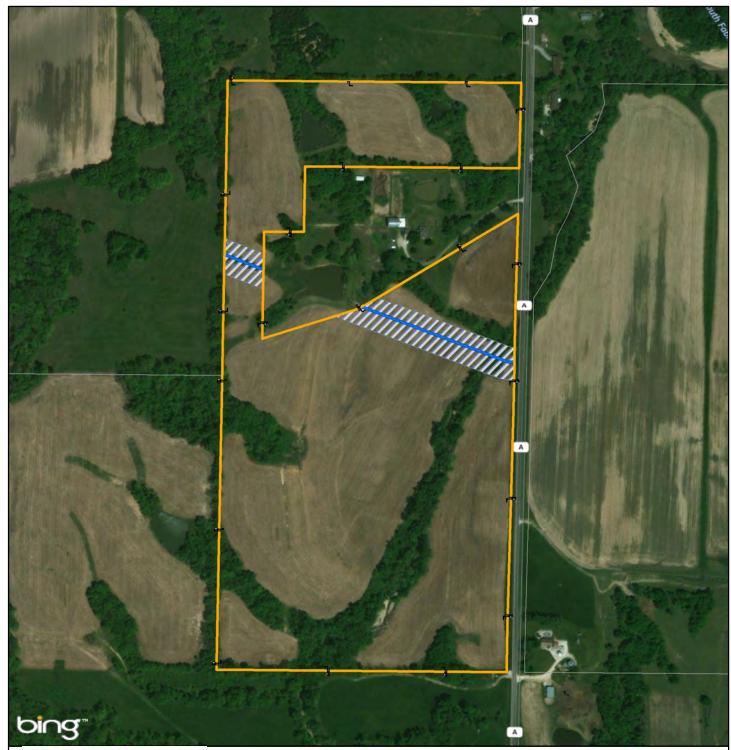
Proposed Easement

Property Boundary

Provided for general discussion purposes only.
This is not a survey product.
This should not be used for authoritative definition of legal boundary, or property title.

Tract No.: MO-MA-426.000

Richard Wolfmeyer





1 in = 400 ft



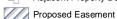
Legend



Proposed Transmission Line



Property Boundary



Adjacent Property Boundaries

Provided for general discussion purposes only. This is not a survey product. This should not be used for authoritative definition of legal boundary, or property title. Tract No.: **MO-MA-427.000**

William P. Griesbaum





1 in = 200 ft



Legend



Proposed Transmission Line

Adjacent Property Boundaries



Property Boundary

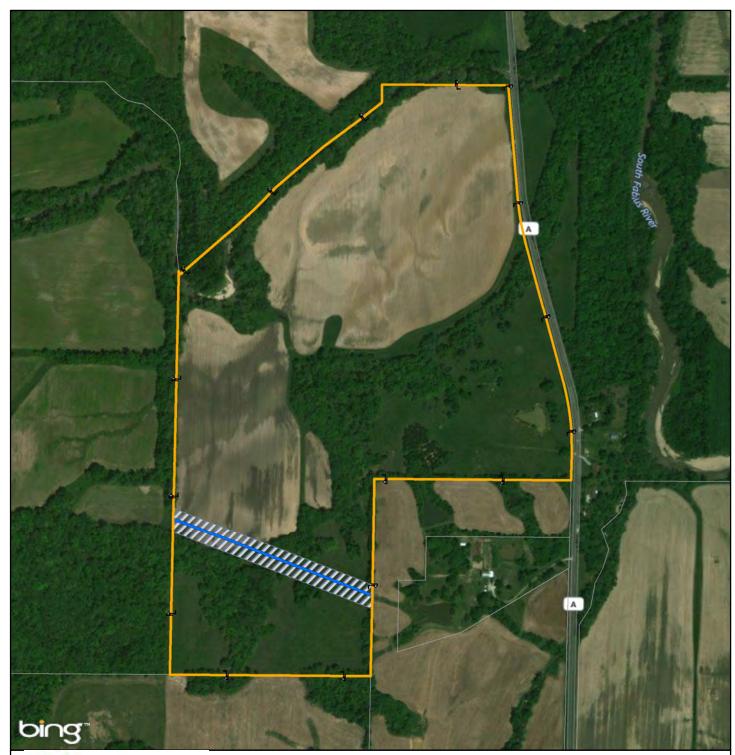


Proposed Easement

Provided for general discussion purposes only.
This is not a survey product.
This should not be used for authoritative definition of legal boundary, or property title.

Tract No.: MO-MA-428.000

Rodney R. Reynolds





1 in = 600 ft



Legend



Proposed Transmission Line Property Boundary



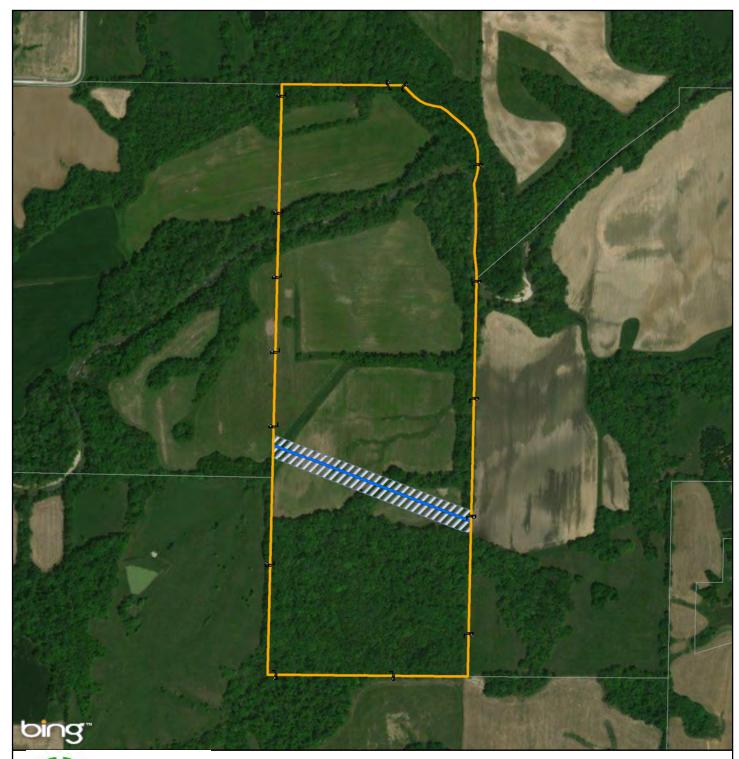
Adjacent Property Boundaries



Proposed Easement

Provided for general discussion purposes only. This is not a survey product. This should not be used for authoritative definition of legal boundary, or property title. Tract No.: MO-MA-429.000

Jack R. Sharkey





1 in = 600 ft



Legend



Proposed Transmission Line



Property Boundary Adjacent Property Boundaries



Proposed Easement

Provided for general discussion purposes only.
This is not a survey product.
This should not be used for authoritative definition of legal boundary, or property title. Tract No.: MO-MA-430.000

Jerry L. Carpenter Trust





1 in = 500 ft



Legend



Proposed Transmission Line



Adjacent Property Boundaries

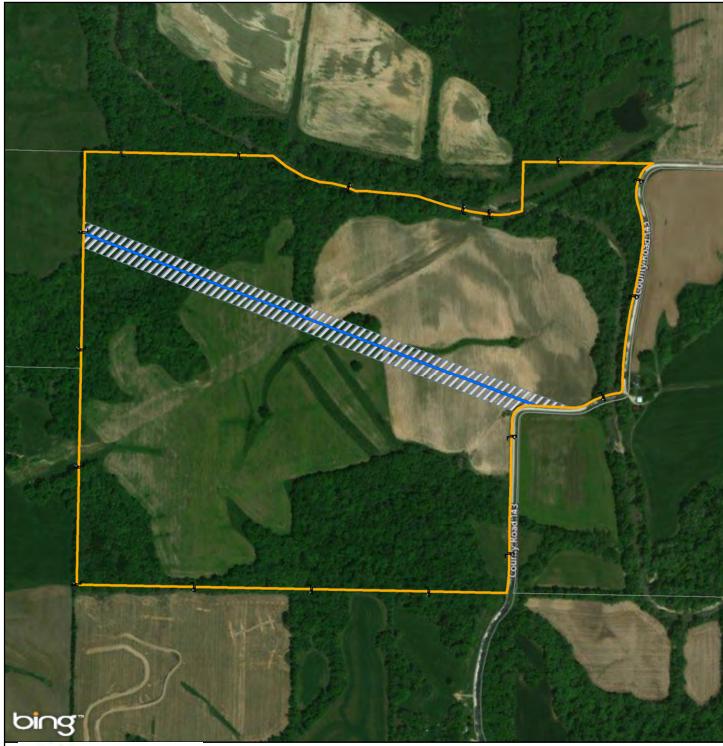


Proposed Easement

Property Boundary

Provided for general discussion purposes only. This is not a survey product. This should not be used for authoritative definition of legal boundary, or property title. Tract No.: MO-MA-431.000

Jerry L. Carpenter Trust





1 in = 600 ft



Legend



Proposed Transmission Line



Adjacent Property Boundaries



Proposed Easement

Property Boundary

Provided for general discussion purposes only. This is not a survey product. This should not be used for authoritative definition of legal boundary, or property title. Tract No.: MO-MA-432.000

Jerry L. Carpenter Trust





1 in = 200 ft



Legend



Proposed Transmission Line



Adjacent Property Boundaries



Proposed Easement

Property Boundary

Provided for general discussion purposes only.
This is not a survey product.
This should not be used for authoritative definition of legal boundary, or property title.

Tract No.: MO-MA-433.000

Marvin W. Bringer





1 in = 90 ft



Legend



Proposed Transmission Line

Adjacent Property Boundaries



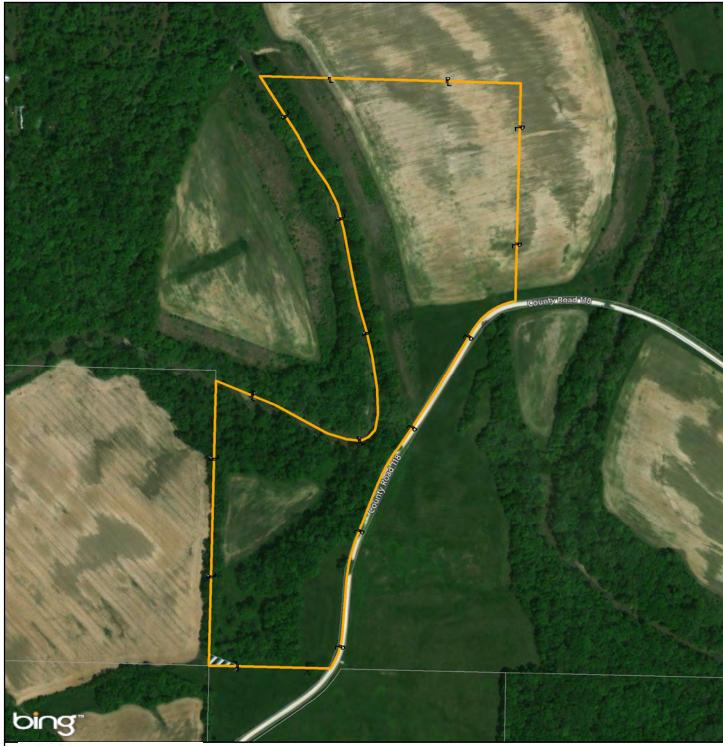
Property Boundary



Proposed Easement

Provided for general discussion purposes only. This is not a survey product. This should not be used for authoritative definition of legal boundary, or property title. Tract No.: MO-MA-434.000

Bringer Family Trust U/T/A Dated January 12, 2012





1 in = 400 ft



Legend



Proposed Transmission Line



Property Boundary Adjacent Property Boundaries



Proposed Easement

Provided for general discussion purposes only.
This is not a survey product.
This should not be used for authoritative definition of legal boundary, or property title.

Tract No.: MO-MA-436.000

Marvin W. Bringer





1 in = 400 ft



Legend



Proposed Transmission Line



Adjacent Property Boundaries



Proposed Easement

Property Boundary

Provided for general discussion purposes only.
This is not a survey product.
This should not be used for authoritative definition of legal boundary, or property title.

Tract No.: MO-MA-523.000

Joyce M. Bruner





1 in = 400 ft



Legend



Proposed Transmission Line



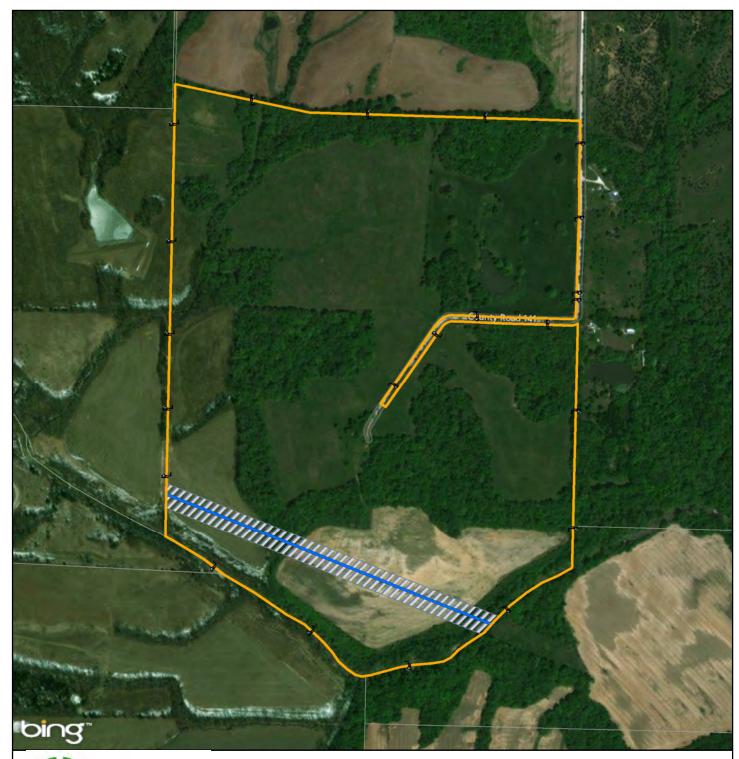
Property Boundary



Adjacent Property Boundaries Proposed Easement

Provided for general discussion purposes only. This is not a survey product. This should not be used for authoritative definition of legal boundary, or property title. Tract No.: MO-MA-437.000

Joyce M. Bruner





1 in = 600 ft



Legend



Proposed Transmission Line



Property Boundary Adjacent Property Boundaries

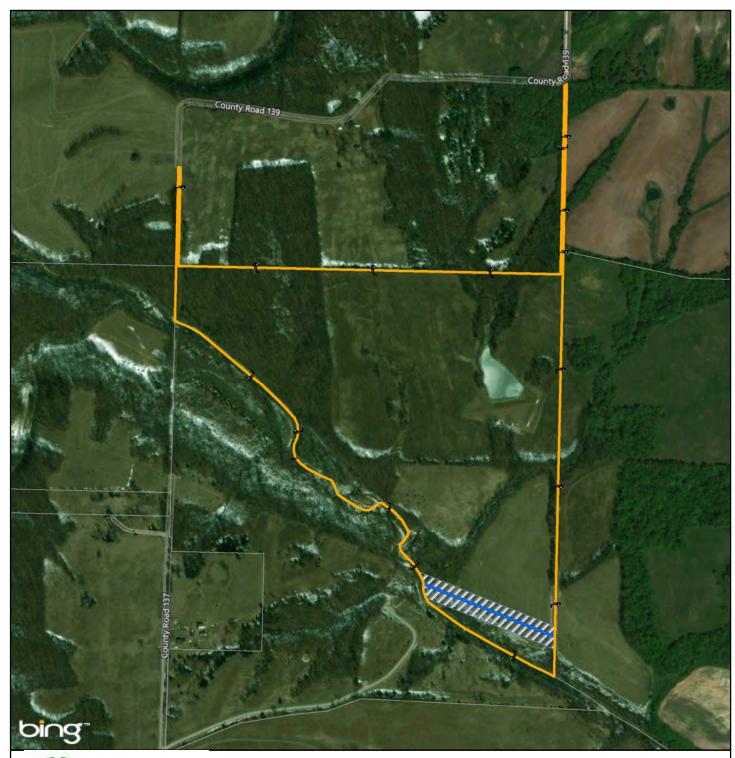


Proposed Easement

Provided for general discussion purposes only.
This is not a survey product.
This should not be used for authoritative definition of legal boundary, or property title.

Tract No.: MO-MA-438.000

Marvin W. Bringer





1 in = 700 ft



Legend



Proposed Transmission Line



Property Boundary Adjacent Property Boundaries



Proposed Easement

Provided for general discussion purposes only.
This is not a survey product.
This should not be used for authoritative definition of legal boundary, or property title.

Tract No.: MO-MA-600.000

Bringer Family Trust U/T/A Dated January 12, 2012





1 in = 500 ft



Legend



Proposed Transmission Line Property Boundary



Adjacent Property Boundaries



Proposed Easement

Provided for general discussion purposes only.
This is not a survey product.
This should not be used for authoritative definition of legal boundary, or property title. Tract No.: MO-MA-601.000

The Conservation Commission of the State of Missouri





1 in = 200 ft



Legend



Proposed Transmission Line



Adjacent Property Boundaries



Proposed Easement

Property Boundary

Provided for general discussion purposes only.
This is not a survey product.
This should not be used for authoritative definition of legal boundary, or property title.

Tract No.: MO-MA-602.000

Rollins Family Trust





1 in = 300 ft



Legend



Proposed Transmission Line



Property Boundary



Adjacent Property Boundaries Proposed Easement

Provided for general discussion purposes only.
This is not a survey product.
This should not be used for authoritative definition of legal boundary, or property title.

Tract No.:

MO-MA-603.000

Albert L. Corey





1 in = 200 ft



Legend



Proposed Transmission Line



Property Boundary Adjacent Property Boundaries



Proposed Easement

Provided for general discussion purposes only.
This is not a survey product.
This should not be used for authoritative definition of legal boundary, or property title.

Tract No.:

MO-MA-604.000

Joseph T. Mulvaney





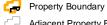
1 in = 200 ft



Legend



Proposed Transmission Line



Adjacent Property Boundaries



Proposed Easement

Provided for general discussion purposes only.
This is not a survey product.
This should not be used for authoritative definition of legal boundary, or property title.

Tract No.: MO-MA-605.000

Timothy L. Schroeder





1 in = 600 ft



Legend



Proposed Transmission Line Property Boundary



Adjacent Property Boundaries



Proposed Easement

Provided for general discussion purposes only. This is not a survey product. This should not be used for authoritative definition of legal boundary, or property title. Tract No.: MO-MA-606.000

Timothy L. Schroeder