



1 in = 300 ft



Tract No.:

MO-KN-637.000

Douglas D. Perrigo

Exhibit B-151

Date Exported: Wednesday, December 20, 2017 2:26:58 PM

Legend

Proposed Transmission Line .

Property Boundary

Adjacent Property Boundaries Proposed Easement

Provided for general discussion purposes only. This is not a survey product. This should not be used for authoritative definition of legal boundary, or property title.





1 in = 300 ft



Provided for general discussion purposes only. This is not a survey product. This should not be used for authoritative definition of legal boundary, or property title. Tract No.: MO-KN-638.000

Karisha V. Devlin

Exhibit B-152

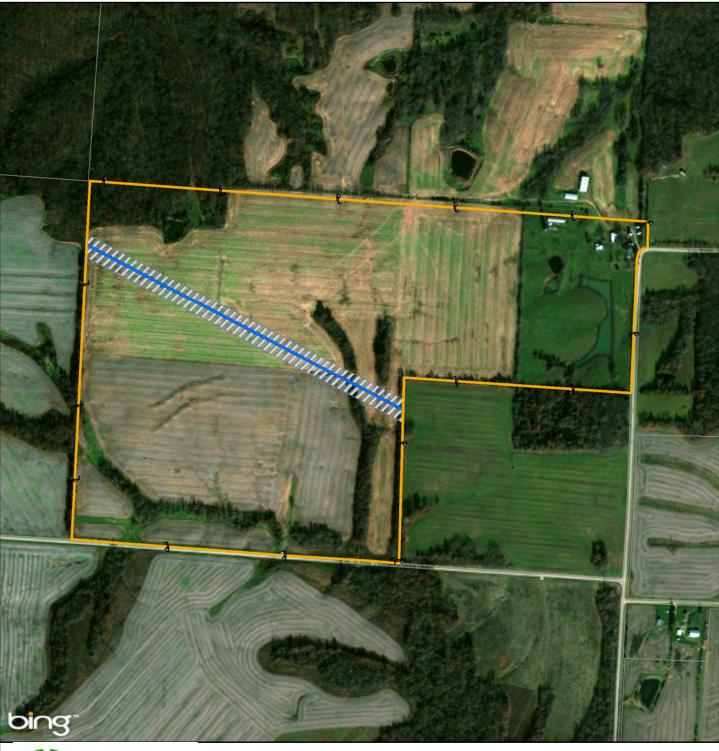
Date Exported: Wednesday, December 20, 2017 2:27:44 PM

Proposed Transmission Line -

Legend

Property Boundary

Adjacent Property Boundaries Proposed Easement





1 in = 700 ft



Legend

Proposed Transmission Line

Property Boundary

Adjacent Property Boundaries Proposed Easement

Provided for general discussion purposes only. This is not a survey product. This should not be used for authoritative definition of legal boundary, or property title.

Tract No.:

MO-KN-639.000

Pam Armbuster

Exhibit B-153

Date Exported: Wednesday, December 20, 2017 2:28:15 PM





1 in = 400 ft



Provided for general discussion purposes only. This is not a survey product. This should not be used for authoritative definition of legal boundary, or property title. Tract No.:

MO-KN-640.000

Thomas J. Deveny

Exhibit B-154

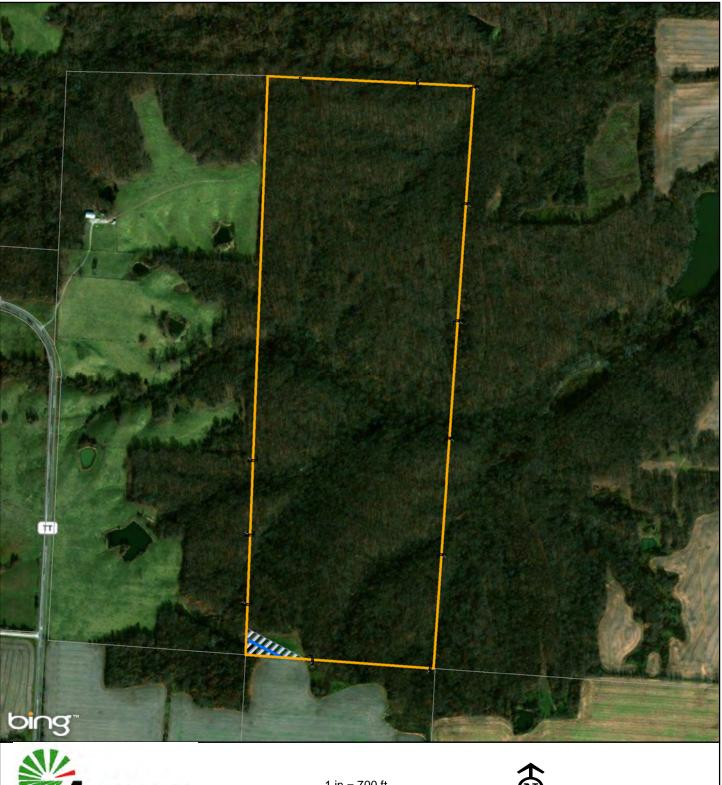
Date Exported: Wednesday, December 20, 2017 2:28:38 PM

Proposed Transmission Line -

Legend

Property Boundary

Adjacent Property Boundaries Proposed Easement





1 in = 700 ft



Legend

Proposed Transmission Line .

Property Boundary Adjacent Property Boundaries

Proposed Easement

Provided for general discussion purposes only. This is not a survey product. This should not be used for authoritative definition of legal boundary, or property title.

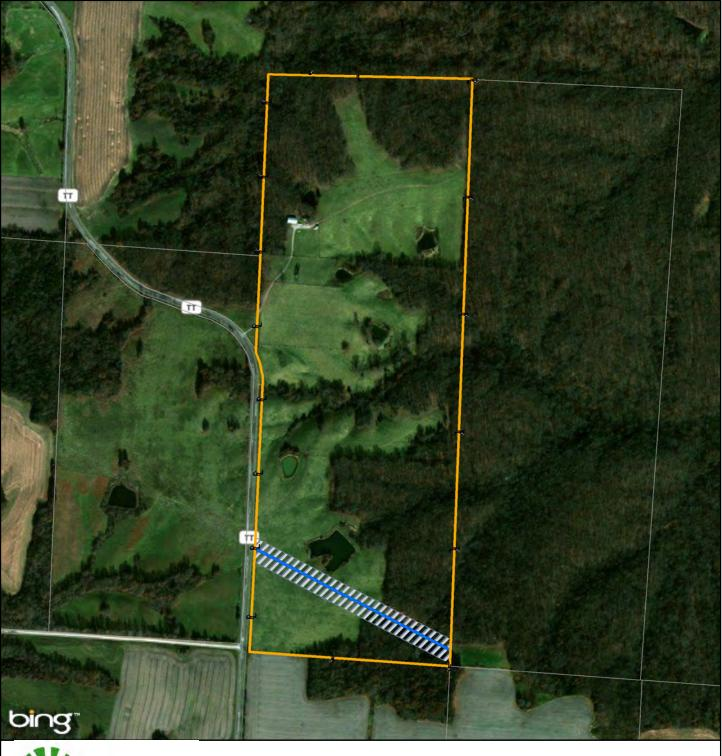
Tract No.:

MO-KN-641.000

The David Wayne Bradley and Elizabeth Catherine Bradley Family Revocable Trust dated September 29, 2010

Exhibit B-155

Date Exported: Thursday, December 21, 2017 9:26:06 AM





1 in = 600 ft



Legend

Proposed Transmission Line

Property Boundary

Adjacent Property Boundaries Proposed Easement

Provided for general discussion purposes only. This is not a survey product. This should not be used for authoritative definition of legal boundary, or property title.

Tract No.:

MO-KN-642.000

The David Wayne Bradley and Elizabeth Catherine Bradley Family Revocable Trust dated September 29, 2010

Exhibit B-156

Date Exported: Thursday, December 21, 2017 9:26:49 AM





1 in = 400 ft



Tract No.:

MO-KN-643.000

Boyd Milton Hatfield

Exhibit B-157

Date Exported: Wednesday, December 20, 2017 2:29:40 PM

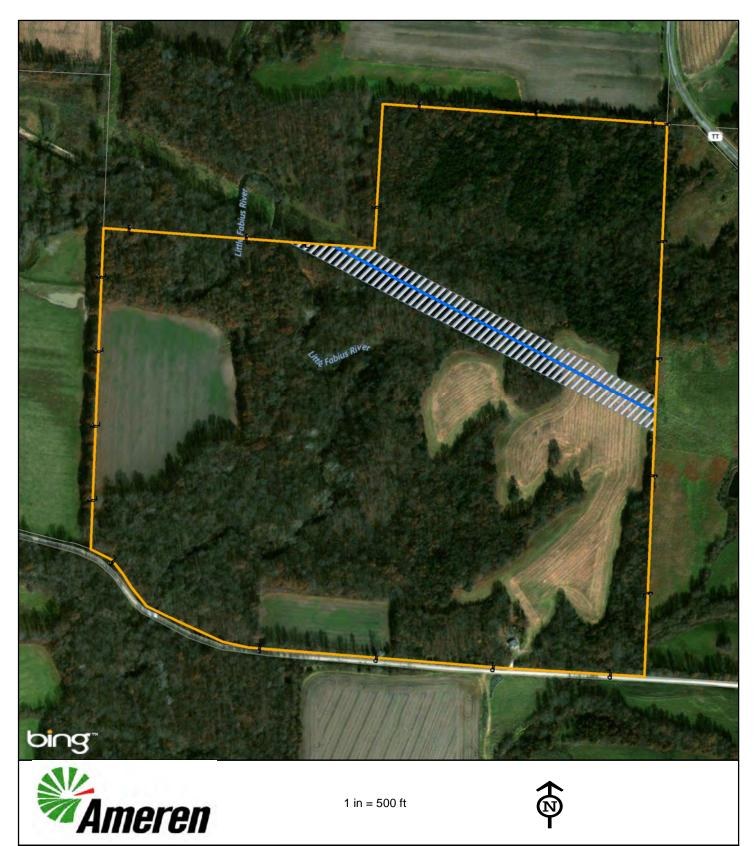
Legend Proposed Transmission Line

Property Boundary

Property Boundary

Adjacent Property Boundaries

Provided for general discussion purposes only. This is not a survey product. This should not be used for authoritative definition of legal boundary, or property title.



Legend

Proposed Transmission Line

Property Boundary

Adjacent Property Boundaries Proposed Easement

Provided for general discussion purposes only. This is not a survey product. This should not be used for authoritative definition of legal boundary, or property title. Tract No.:

MO-KN-644.000

Carol A. Meyer

Exhibit B-158

Date Exported: Wednesday, December 20, 2017 2:30:02 PM



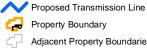




1 in = 400 ft



Legend



Property Boundary

Adjacent Property Boundaries

Proposed Easement

Provided for general discussion purposes only. This is not a survey product. This should not be used for authoritative definition of legal boundary, or property title. Tract No.:

MO-KN-646.000

John A. Nagel Family Trust dated May 22, 1991

Exhibit B-160

Date Exported: Wednesday, December 20, 2017 2:30:42 PM

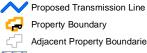




1 in = 500 ft



Legend



Property Boundary

Adjacent Property Boundaries

Proposed Easement

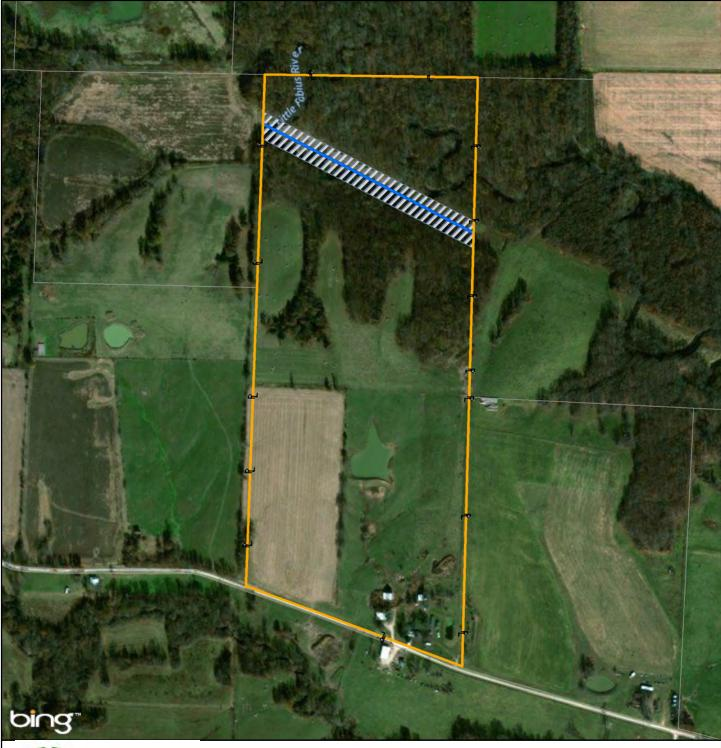
Provided for general discussion purposes only. This is not a survey product. This should not be used for authoritative definition of legal boundary, or property title. Tract No.:

MO-KN-647.000

Kathryn Wilkerson Revocable Trust u/t/a dated 10/13/2016

Exhibit B-161

Date Exported: Wednesday, December 20, 2017 2:30:56 PM

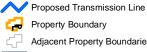




1 in = 600 ft



Legend



Property Boundary

Adjacent Property Boundaries

Proposed Easement


Provided for general discussion purposes only. This is not a survey product. This should not be used for authoritative definition of legal boundary, or property title. Tract No.:

MO-KN-648.000

The Jerry D. Poor and Barbara J. Poor Family Trust

Exhibit B-162

Date Exported: Wednesday, December 20, 2017 2:31:14 PM



Proposed Easement

Exhibit B-163

Date Exported: Wednesday, December 20, 2017 2:31:36 PM

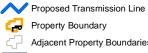




1 in = 200 ft



Legend



Property Boundary

Adjacent Property Boundaries

Proposed Easement

Provided for general discussion purposes only. This is not a survey product. This should not be used for authoritative definition of legal boundary, or property title. Tract No.:

MO-KN-650.000

GSTS, LLC, a Georgia limited liability company

Exhibit B-164

Date Exported: Wednesday, December 20, 2017 2:32:14 PM





1 in = 400 ft



Legend

Proposed Transmission Line

Property Boundary

Adjacent Property Boundaries Proposed Easement

Provided for general discussion purposes only. This is not a survey product. This should not be used for authoritative definition of legal boundary, or property title. Tract No.:

MO-KN-651.110

GSTS, LLC, a Georgia limited liability company

Exhibit B-165

Date Exported: Wednesday, December 20, 2017 2:33:42 PM







Property Boundary

Adjacent Property Boundaries

Provided for general discussion purposes only. This is not a survey product. This should not be used for authoritative definition of legal boundary, or property title. Tract No .:

MO-KN-651.100

GSTS, LLC, a Georgia limited liability company

Exhibit B-166

Date Exported: Wednesday, December 20, 2017 2:33:09 PM

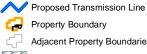




1 in = 700 ft



Legend



Property Boundary

Adjacent Property Boundaries Proposed Easement

Provided for general discussion purposes only. This is not a survey product. This should not be used for authoritative definition of legal boundary, or property title. Tract No.:

MO-KN-651.000

GSTS, LLC, a Georgia limited liability company

Exhibit B-167

Date Exported: Wednesday, December 20, 2017 2:32:40 PM





1 in = 400 ft



Legend



Proposed Transmission LineProperty Boundary

Adjacent Property Boundaries

Proposed Easement

Provided for general discussion purposes only. This is not a survey product. This should not be used for authoritative definition of legal boundary, or property title. Tract No.:

MO-KN-652.000

John A. Nagel Family Trust dated May 22, 1991

Exhibit B-168

Date Exported: Wednesday, December 20, 2017 2:33:57 PM





1 in = 400 ft



Legend

Proposed Transmission Line

Property Boundary Adjacent Property Boundaries

Proposed Easement

Provided for general discussion purposes only. This is not a survey product. This should not be used for authoritative definition of legal boundary, or property title. Tract No.:

MO-KN-653.000

John A. Nagel Family Trust dated May 22, 1991

Exhibit B-169

Date Exported: Wednesday, December 20, 2017 2:34:17 PM

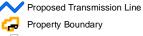




1 in = 500 ft



Legend



Property Boundary

Adjacent Property Boundaries Proposed Easement

Provided for general discussion purposes only. This is not a survey product. This should not be used for authoritative definition of legal boundary, or property title. Tract No.:

MO-KN-654.000

The Dillys L. Nagel Family Trust, an inter vivos trust,

Exhibit B-170

Date Exported: Wednesday, December 20, 2017 2:34:38 PM

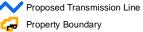




1 in = 500 ft



Legend



Property Boundary

Adjacent Property Boundaries Proposed Easement

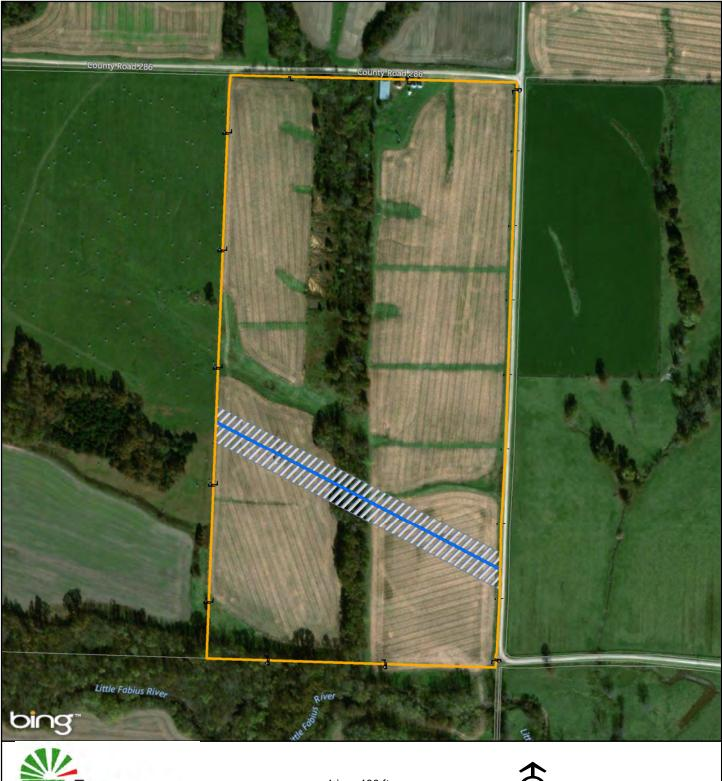
Provided for general discussion purposes only. This is not a survey product. This should not be used for authoritative definition of legal boundary, or property title. Tract No.:

MO-KN-655.000

The Dillys L. Nagel Family Trust, an inter vivos trust,

Exhibit B-171

Date Exported: Wednesday, December 20, 2017 2:34:57 PM





1 in = 400 ft



Legend

Proposed Transmission Line -

Property Boundary

Adjacent Property Boundaries Proposed Easement

Provided for general discussion purposes only. This is not a survey product. This should not be used for authoritative definition of legal boundary, or property title. Tract No.:

MO-KN-656.000

Dorothy Gibbons Irrevocable Trust dated January 21, 2013

Exhibit B-172

Date Exported: Wednesday, December 20, 2017 2:35:14 PM



Legend



Property Boundary

Adjacent Property Boundaries Proposed Easement

Provided for general discussion purposes only. This is not a survey product. This should not be used for authoritative definition of legal boundary, or property title.

Tract No.:

MO-KN-657.000

Everett Grant Parsons Revocable Trust Dated December 31, 2003

Exhibit B-173

Date Exported: Wednesday, December 20, 2017 2:35:33 PM



Date Exported: Wednesday, December 20, 2017 2:35:54 PM





1 in = 400 ft



Legend

Proposed Transmission Line

Property Boundary

Adjacent Property Boundaries


Provided for general discussion purposes only. This is not a survey product. This should not be used for authoritative definition of legal boundary, or property title. Tract No .:

MO-KN-659.000

John A. Nagel Family Trust dated May 22, 1991

Exhibit B-175

Date Exported: Wednesday, December 20, 2017 2:36:29 PM



Date Exported: Thursday, December 21, 2017 9:57:59 AM



Legend

Proposed Transmission Line

Property Boundary -

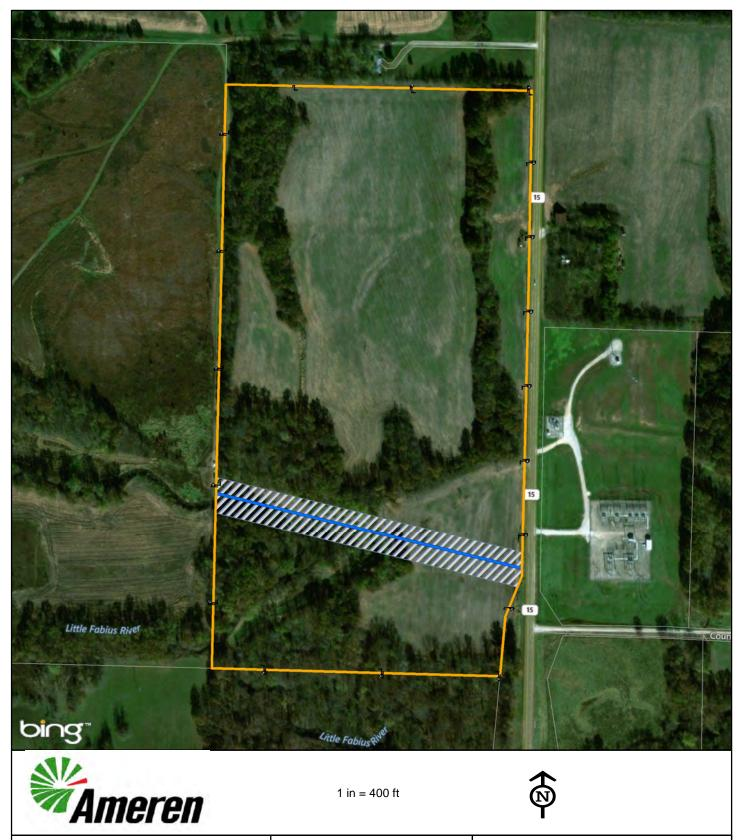
Adjacent Property Boundaries Proposed Easement

Provided for general discussion purposes only. This is not a survey product. This should not be used for authoritative definition of legal boundary, or property title.

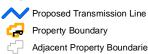
Northeast Missouri Electric Power Cooperative

Exhibit B-177

Date Exported: Wednesday, December 20, 2017 2:36:58 PM



Legend



Property Boundary

Adjacent Property Boundaries

Proposed Easement

Provided for general discussion purposes only. This is not a survey product. This should not be used for authoritative definition of legal boundary, or property title. Tract No.:

MO-KN-662.000

Danny J. Gibbons

Exhibit B-178

Date Exported: Wednesday, December 20, 2017 2:37:15 PM



Legend

Proposed Transmission Line -

Property Boundary Adjacent Property Boundaries

Proposed Easement

Provided for general discussion purposes only. This is not a survey product. This should not be used for authoritative definition of legal boundary, or property title. Tract No.:

MO-KN-663.000

Joseph and Veronica Thomas Trust dated January 20, 2011

Exhibit B-179

Date Exported: Wednesday, December 20, 2017 2:37:31 PM





1 in = 900 ft



Legend



Property Boundary

Adjacent Property Boundaries Proposed Easement

Provided for general discussion purposes only. This is not a survey product. This should not be used for authoritative definition of legal boundary, or property title.

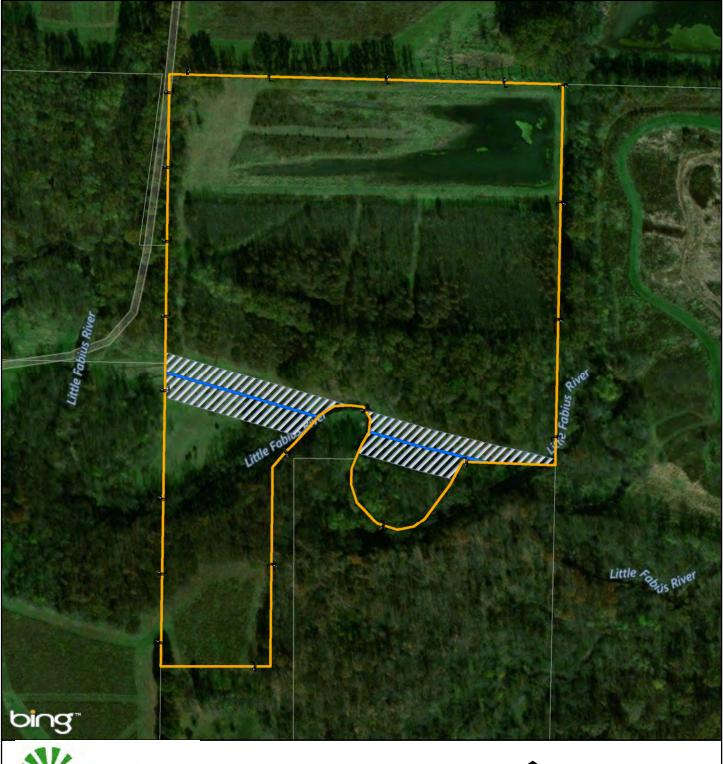
Tract No.:

MO-KN-664.000

James E. Parrish

Exhibit B-180

Date Exported: Wednesday, December 20, 2017 2:37:55 PM





1 in = 300 ft



Legend

Proposed Transmission Line -

Property Boundary

Adjacent Property Boundaries Proposed Easement

Provided for general discussion purposes only. This is not a survey product. This should not be used for authoritative definition of legal boundary, or property title. Tract No.:

MO-KN-665.000

Karen R. Stone

Exhibit B-181

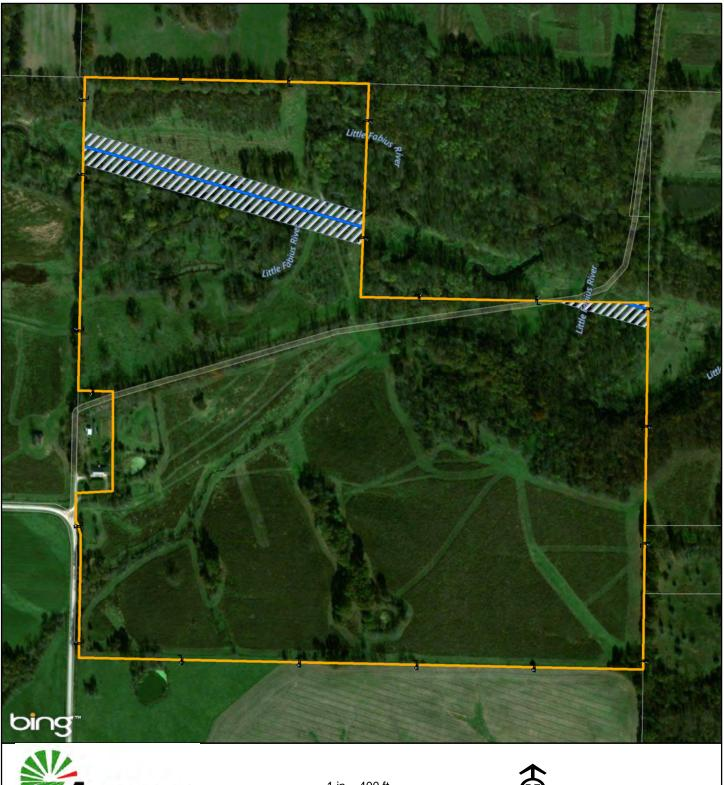
Date Exported: Wednesday, December 20, 2017 2:38:19 PM



Proposed Easement

Exhibit B-182

Date Exported: Wednesday, December 20, 2017 2:38:34 PM





1 in = 400 ft



Provided for general

Tract No.: MO-KN-667.000

Karen R. Stone

Exhibit B-183

Date Exported: Wednesday, December 20, 2017 2:39:07 PM

Proposed Transmission Line

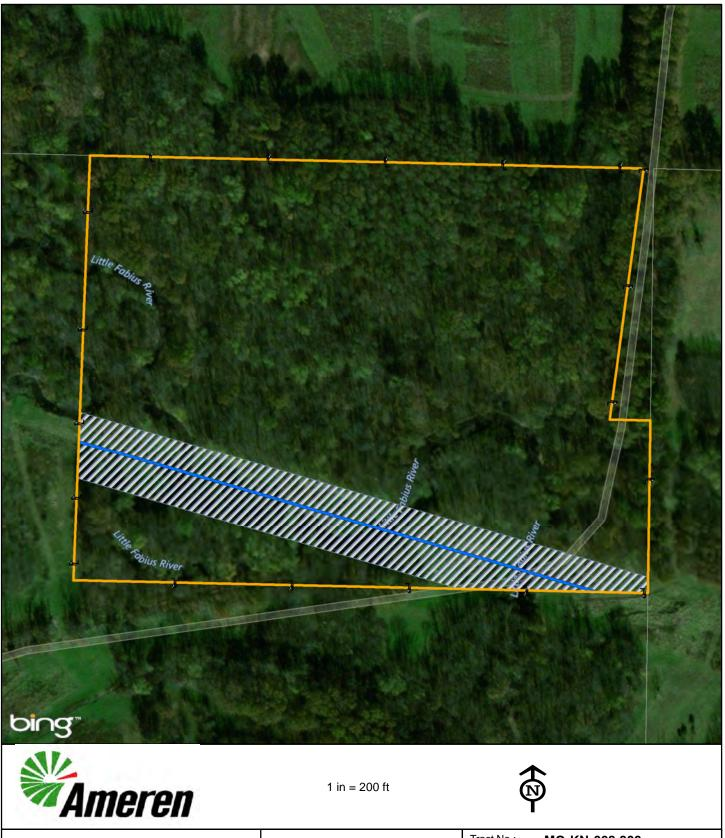
Legend

Property Boundary -

Adjacent Property Boundaries

Proposed Easement

discussion purposes only. This is not a survey product. This should not be used for authoritative definition of legal boundary, or property title.



Legend

Proposed Transmission Line -

Property Boundary

Adjacent Property Boundaries Proposed Easement

Provided for general discussion purposes only. This is not a survey product. This should not be used for authoritative definition of legal boundary, or property title.

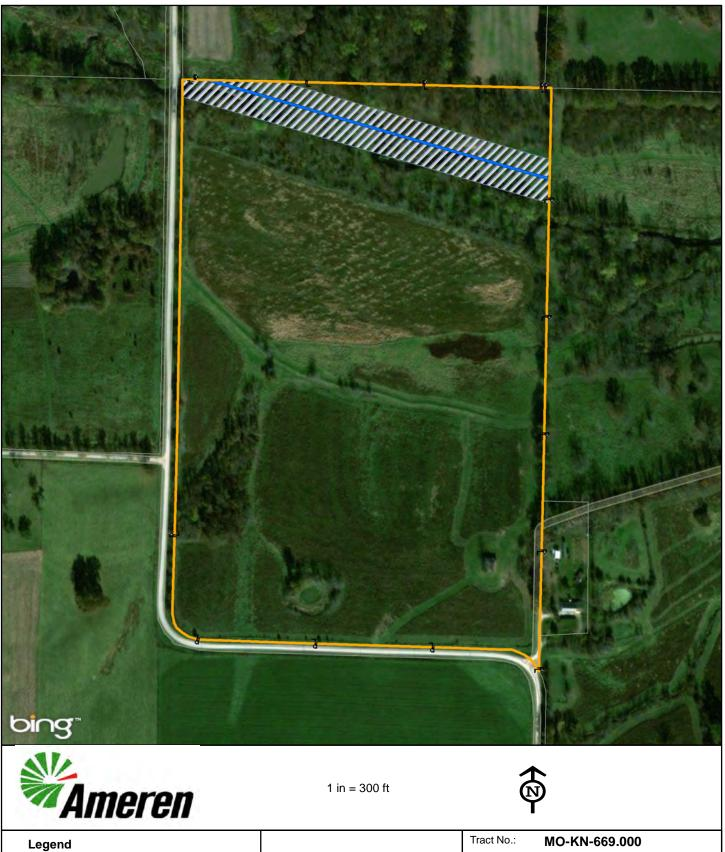
Tract No.:

MO-KN-668.000

Lewis S. Fleak Trust under Trust Agreement dated November 22, 2010

Exhibit B-184

Date Exported: Wednesday, December 20, 2017 2:39:31 PM



Proposed Transmission Line

Property Boundary

Adjacent Property Boundaries Proposed Easement

Provided for general discussion purposes only. This is not a survey product. This should not be used for authoritative definition of legal boundary, or property title.

Karen R. Stone

Exhibit B-185

Date Exported: Wednesday, December 20, 2017 2:40:02 PM



Adjacent Property Boundaries

Proposed Easement

Exhibit B-186

Date Exported: Wednesday, December 20, 2017 2:40:18 PM





1 in = 200 ft



Legend

Proposed Transmission Line -

Property Boundary

Adjacent Property Boundaries Proposed Easement

Provided for general discussion purposes only. This is not a survey product. This should not be used for authoritative definition of legal boundary, or property title.

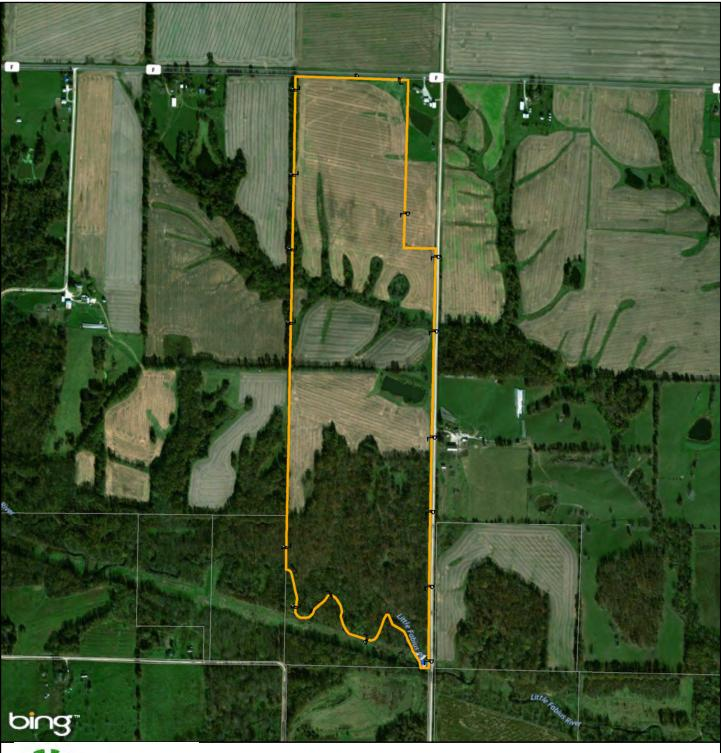
Tract No.:

MO-KN-671.000

David R. Pullen

Exhibit B-187

Date Exported: Wednesday, December 20, 2017 2:40:45 PM





1 in = 900 ft



Tract No.:

MO-KN-672.000

Karen R. Stone

Exhibit B-188

Date Exported: Wednesday, December 20, 2017 2:41:09 PM


Legend

Proposed Transmission Line

Property Boundary

Adjacent Property Boundaries

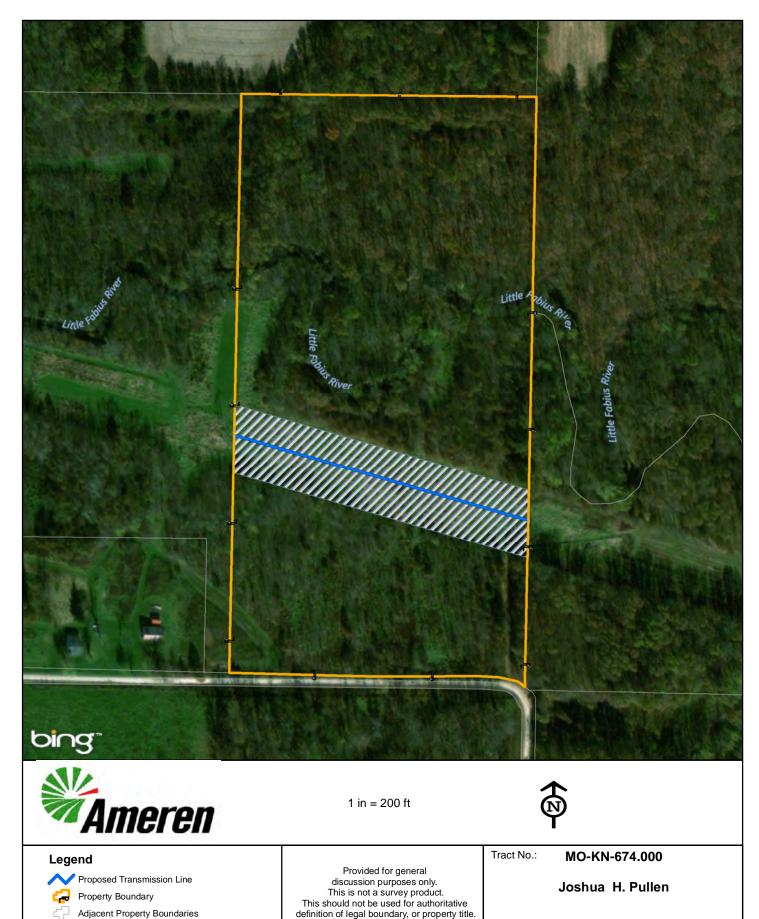
Provided for general discussion purposes only. This is not a survey product. This should not be used for authoritative definition of legal boundary, or property title.



Proposed Easement

Exhibit B-189

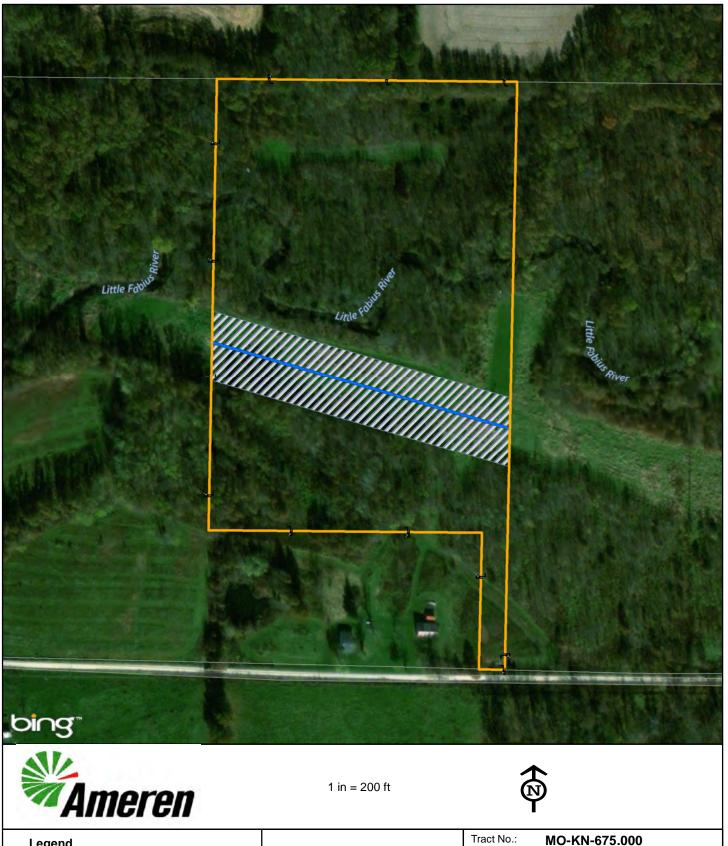
Date Exported: Wednesday, December 20, 2017 2:41:34 PM



Proposed Easement

Exhibit B-190

Date Exported: Wednesday, December 20, 2017 2:41:47 PM



Legend

Proposed Transmission Line -

Property Boundary Adjacent Property Boundaries

Proposed Easement

Provided for general discussion purposes only. This is not a survey product. This should not be used for authoritative definition of legal boundary, or property title.

The Aubuchon Family Trust dated February 17, 2003

Exhibit B-191

Date Exported: Wednesday, December 20, 2017 2:42:06 PM



Legend

-

Proposed Transmission Line

Property Boundary

Adjacent Property Boundaries

Provided for general discussion purposes only. This is not a survey product. This should not be used for authoritative definition of legal boundary, or property title. Tract No.:

o.: MO-KN-676.000

The Aubuchon Family Trust dated February 17, 2003

Exhibit B-192

Date Exported: Wednesday, December 20, 2017 2:42:21 PM





1 in = 400 ft



Legend



Property Boundary

Adjacent Property Boundaries

Proposed Easement

Provided for general discussion purposes only. This is not a survey product. This should not be used for authoritative definition of legal boundary, or property title. Tract No.:

MO-KN-677.000

N. MO. Expedition LLC, a Missouri Limited Liability Company

Exhibit B-193

Date Exported: Wednesday, December 20, 2017 2:42:40 PM





1 in = 600 ft



Legend

ſ,

Proposed Transmission Line -

Property Boundary

Adjacent Property Boundaries Proposed Easement

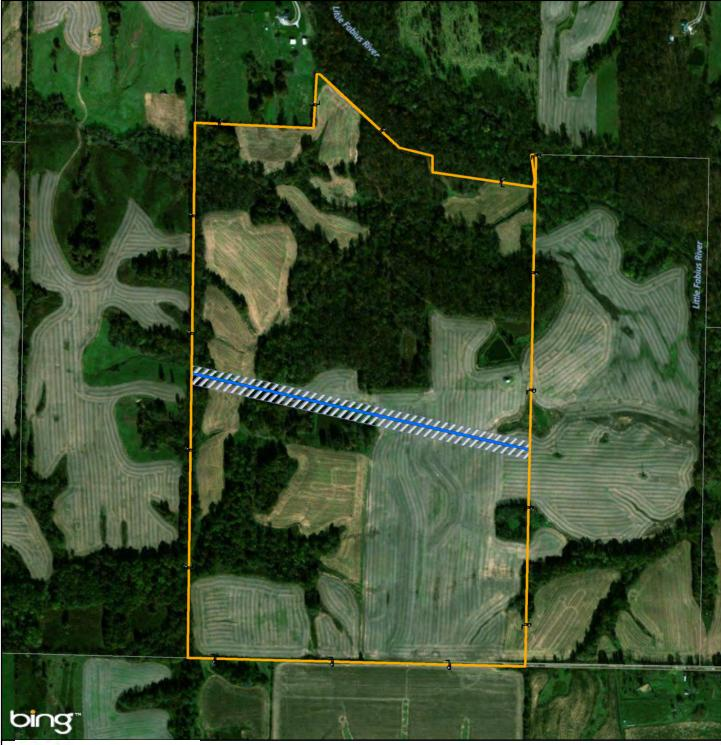
Provided for general discussion purposes only. This is not a survey product. This should not be used for authoritative definition of legal boundary, or property title. Tract No.:

MO-KN-678.000

N. MO. Expedition LLC, a Missouri Limited Liability Company

Exhibit B-194

Date Exported: Wednesday, December 20, 2017 2:43:05 PM






1 in = 700 ft



Legend



Property Boundary

Adjacent Property Boundaries Proposed Easement

Provided for general discussion purposes only. This is not a survey product. This should not be used for authoritative definition of legal boundary, or property title. Tract No.:

MO-KN-679.000

N. MO. Expedition LLC, a Missouri Limited Liability Company

Exhibit B-195

Date Exported: Wednesday, December 20, 2017 2:43:18 PM





1 in = 900 ft



Legend

Proposed Transmission Line .

Property Boundary

Adjacent Property Boundaries Proposed Easement

Provided for general discussion purposes only. This is not a survey product. This should not be used for authoritative definition of legal boundary, or property title. Tract No.:

MO-KN-680.000

N. MO. Expedition LLC, a Missouri Limited Liability Company

Exhibit B-196

Date Exported: Wednesday, December 20, 2017 2:43:34 PM





Legend

-

1 in = 400 ft



Provided for general

Tract No.: MO-KN-681.000

Jackie Carol Howerton

Property Boundary Adjacent Property Boundaries

Proposed Easement

Proposed Transmission Line

discussion purposes only. This is not a survey product. This should not be used for authoritative definition of legal boundary, or property title.

Exhibit B-197

Date Exported: Wednesday, December 20, 2017 2:43:57 PM



Legend

Proposed Transmission Line -0

Property Boundary

Adjacent Property Boundaries Proposed Easement

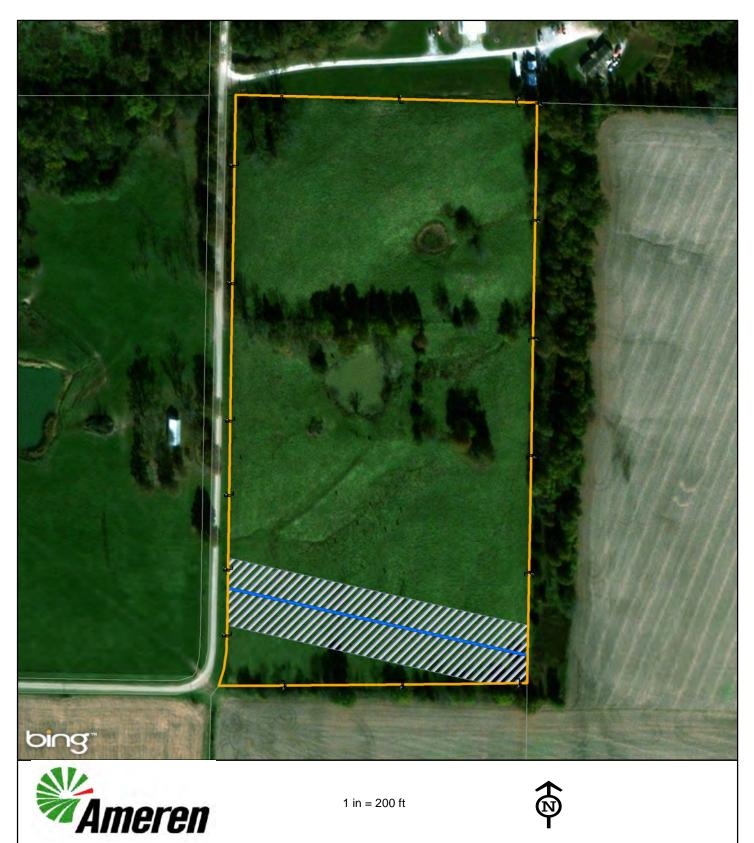
Provided for general discussion purposes only. This is not a survey product. This should not be used for authoritative definition of legal boundary, or property title.

Tract No.: MO-KN-682.000

Jackie Carol Howerton

Exhibit B-198

Date Exported: Wednesday, December 20, 2017 2:44:28 PM



Legend

-

Proposed Transmission Line

Property Boundary

Adjacent Property Boundaries

Provided for general discussion purposes only. This is not a survey product. This should not be used for authoritative definition of legal boundary, or property title.

Tract No.:

MO-KN-683.000

The Joe Allen Moyer Family Trust, an inter vivos trust

Exhibit B-199

Date Exported: Wednesday, December 20, 2017 2:45:04 PM



Date Exported: Wednesday, December 20, 2017 2:45:28 PM