



1 in = 300 ft



Legend

Proposed Transmission Line

Property Boundary

Adjacent Property Boundaries Proposed Easement

Provided for general discussion purposes only. This is not a survey product. This should not be used for authoritative definition of legal boundary, or property title.

Tract No.:

MO-AD-633.000

Darrell W. Hawthorne

Exhibit B-251

Date Exported: Wednesday, December 20, 2017 1:39:36 PM



Legend

Proposed Transmission Line -

Property Boundary

Adjacent Property Boundaries Proposed Easement

Provided for general discussion purposes only. This is not a survey product. This should not be used for authoritative definition of legal boundary, or property title.

Tract No.: MO-AD-634.000

Frank M. Pickens

Exhibit B-252

Date Exported: Wednesday, December 20, 2017 1:39:51 PM





1 in = 200 ft



Legend

Proposed Transmission Line -

Property Boundary

Adjacent Property Boundaries Proposed Easement

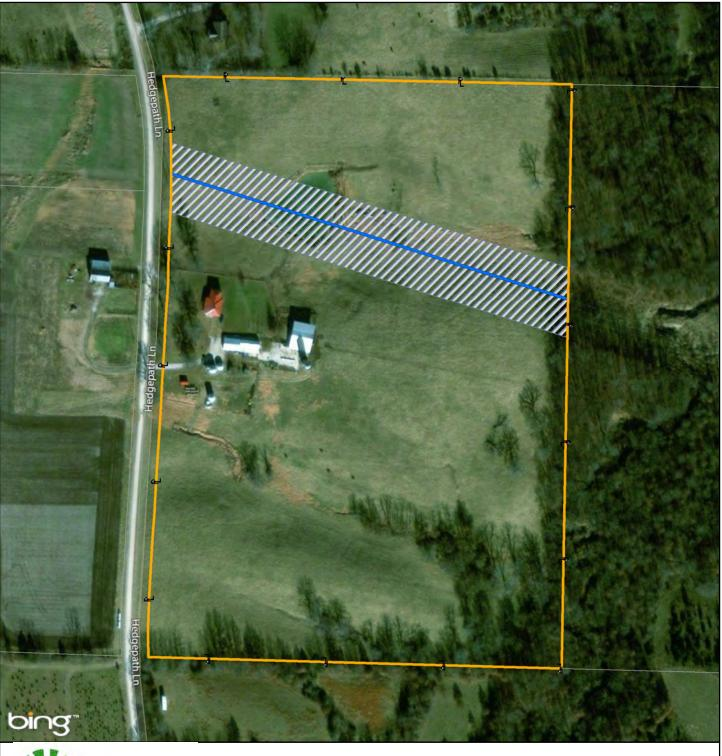
Provided for general discussion purposes only. This is not a survey product. This should not be used for authoritative definition of legal boundary, or property title. Tract No.:

MO-AD-635.000

Frank M. Pickens

Exhibit B-253

Date Exported: Wednesday, December 20, 2017 1:40:21 PM

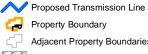




1 in = 200 ft



Legend



Property Boundary

Adjacent Property Boundaries Proposed Easement

Provided for general discussion purposes only. This is not a survey product. This should not be used for authoritative definition of legal boundary, or property title.

Tract No.:

MO-AD-636.000

Steven R. Richardson

Exhibit B-254

Date Exported: Wednesday, December 20, 2017 1:40:39 PM





1 in = 200 ft



Tract No.:

MO-AD-637.000

Steven R. Richardson

Exhibit B-255

Date Exported: Wednesday, December 20, 2017 1:40:53 PM

Legend

Proposed Transmission Line

Property Boundary

Adjacent Property Boundaries Proposed Easement

Provided for general discussion purposes only. This is not a survey product. This should not be used for authoritative definition of legal boundary, or property title.



Exhibit B-256

Date Exported: Wednesday, December 20, 2017 1:41:05 PM



Date Exported: Wednesday, December 20, 2017 1:41:18 PM





1 in = 200 ft



Tract No.:

MO-AD-640.000

Matthew W. Glenn

Exhibit B-258

Date Exported: Wednesday, December 20, 2017 1:41:44 PM

Proposed Transmission Line -

Legend

Property Boundary

Adjacent Property Boundaries Proposed Easement

Provided for general discussion purposes only. This is not a survey product. This should not be used for authoritative definition of legal boundary, or property title.





1 in = 400 ft



Legend

Proposed Transmission Line
Property Boundary

Adjacent Property Boundaries

Provided for general discussion purposes only. This is not a survey product. This should not be used for authoritative definition of legal boundary, or property title. Tract No.:

MO-AD-042.305

Thomas R. Barnes

Exhibit B-259

Date Exported: Wednesday, December 20, 2017 1:28:45 PM





1 in = 400 ft



Provided for general discussion purposes only. This is not a survey product. This should not be used for authoritative definition of legal boundary, or property title. Tract No.:

MO-AD-042.300

Scott R. Barnes

Exhibit B-260

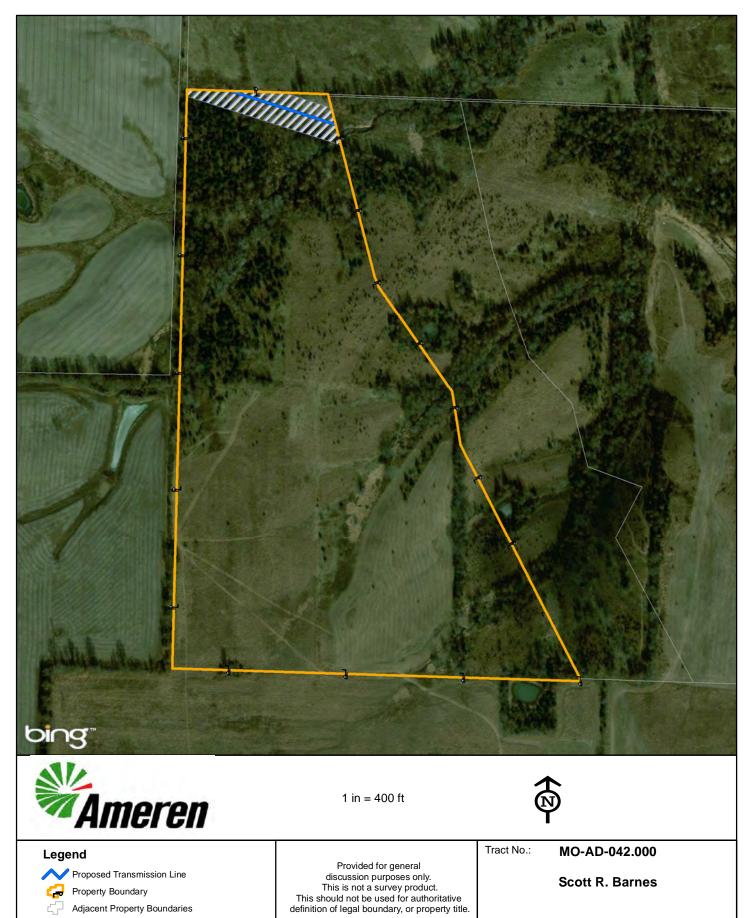
Date Exported: Wednesday, December 20, 2017 1:28:34 PM

Legend

Proposed Transmission Line

Property Boundary

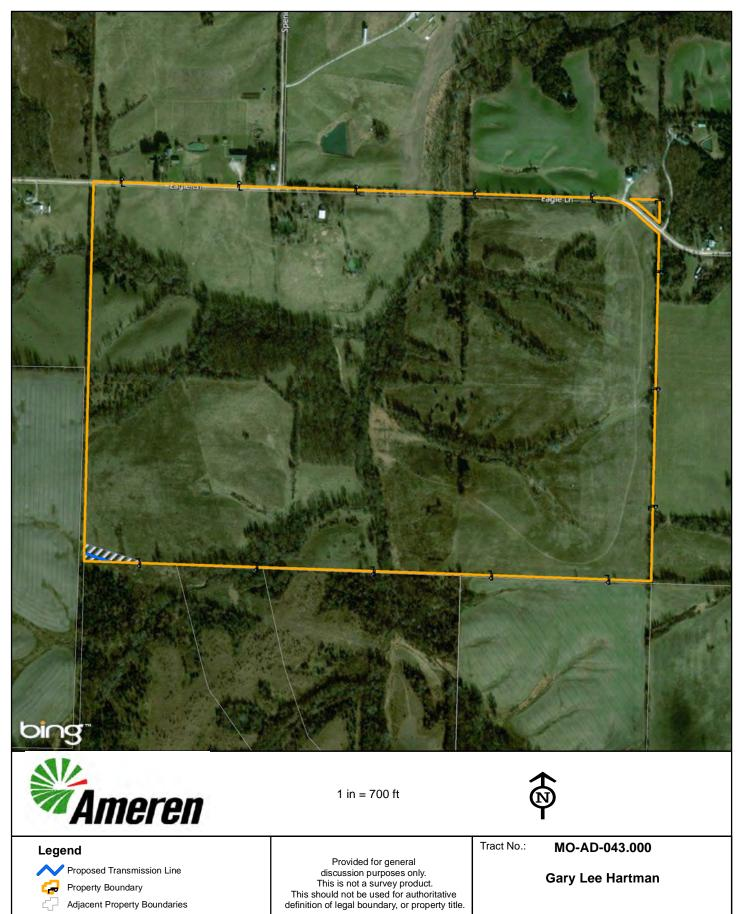
Adjacent Property Boundaries Proposed Easement



Proposed Easement

Exhibit B-261

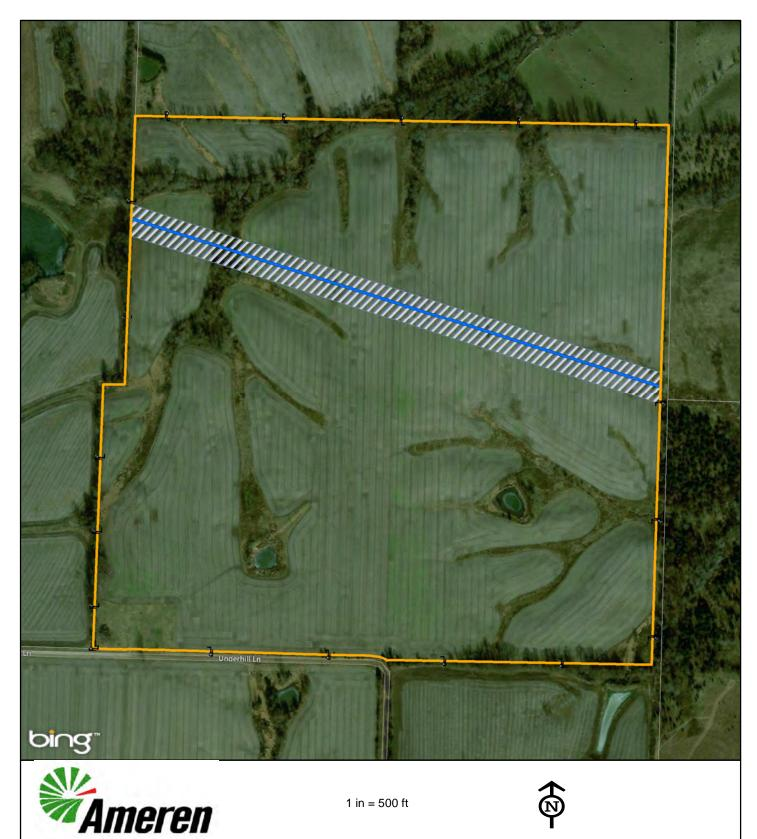
Date Exported: Wednesday, December 20, 2017 1:27:04 PM



Proposed Easement

Exhibit B-262

Date Exported: Wednesday, December 20, 2017 1:28:52 PM



Legend

Proposed Transmission Line

Property Boundary

Adjacent Property Boundaries

Provided for general discussion purposes only. This is not a survey product. This should not be used for authoritative definition of legal boundary, or property title. Tract No .:

.: MO-AD-042.200

Harold M. Biggs

Exhibit B-263

Date Exported: Wednesday, December 20, 2017 1:27:12 PM





1 in = 600 ft



Legend

Proposed Transmission Line

Property Boundary

Adjacent Property Boundaries

Proposed Easement

Provided for general discussion purposes only. This is not a survey product. This should not be used for authoritative definition of legal boundary, or property title. Tract No.: MO-AD-042.200.500

Ralph Joseph Pink Family Trust created pursuant to Article 9 of the Ralph Joseph Pink Revocable Trust, dated November 3, ¹⁹⁹ Exhibit B-264

Date Exported: Thursday, December 21, 2017 9:22:00 AM



Legend

Proposed Transmission Line

Property Boundary

Adjacent Property Boundaries

Proposed Easement

Provided for general discussion purposes only. This is not a survey product. This should not be used for authoritative definition of legal boundary, or property title.

Tract No.: MO-AD-042.200.505

Roger A. Brown

Exhibit B-265

Date Exported: Wednesday, December 20, 2017 1:27:29 PM





1 in = 500 ft



Legend

Proposed Transmission Line

Property Boundary

Adjacent Property Boundaries

Proposed Easement

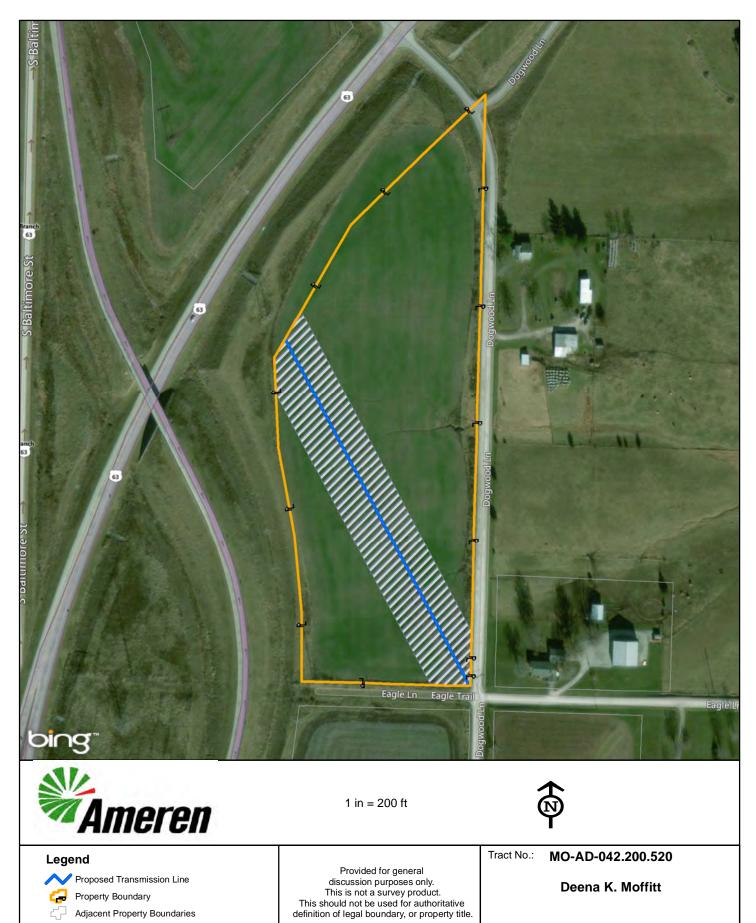
Provided for general discussion purposes only. This is not a survey product. This should not be used for authoritative definition of legal boundary, or property title. Tract No.: MO-AD-042.200.510

Ralph Joseph Pink Family Trust created pursuant to Article 9 of the Ralph Joseph Pink Revocable Trust, dated November 3, ¹⁹⁹Exhibit B-266

Date Exported: Thursday, December 21, 2017 9:20:48 AM



Date Exported: Wednesday, December 20, 2017 1:27:45 PM



Proposed Easement

Exhibit B-268

Date Exported: Wednesday, December 20, 2017 1:27:53 PM



Date Exported: Wednesday, December 20, 2017 1:28:01 PM



Proposed Easement

Exhibit B-270

Date Exported: Wednesday, December 20, 2017 1:28:09 PM





1 in = 300 ft



Tract No.: MO-AD-042.200.535

Riley Wayne Johnson

Exhibit B-271

Date Exported: Wednesday, December 20, 2017 1:28:16 PM

Legend

Proposed Transmission Line
Property Boundary

Property Boundary

Adjacent Property Boundaries

Provided for general discussion purposes only. This is not a survey product. This should not be used for authoritative definition of legal boundary, or property title.





1 in = 200 ft



Legend

Proposed Transmission Line

Property Boundary

Adjacent Property Boundaries Proposed Easement

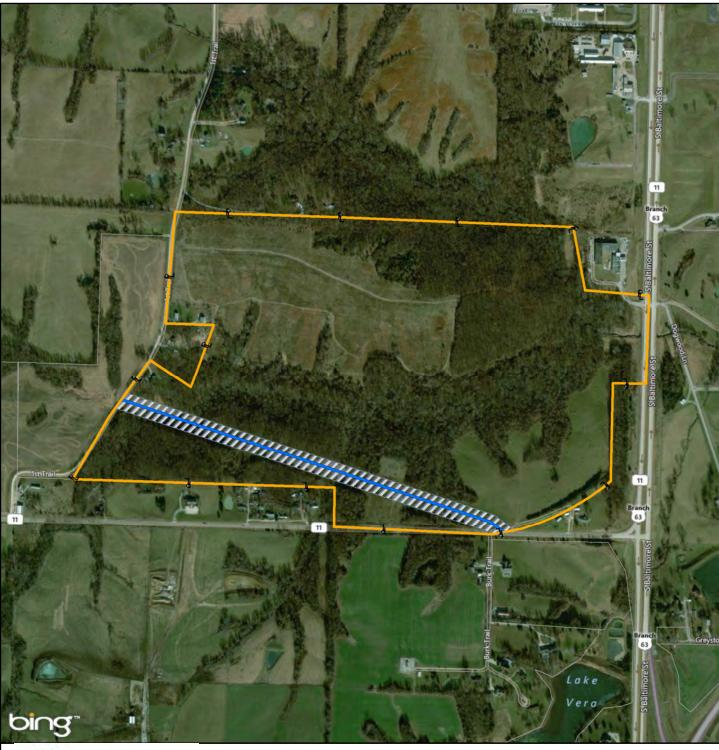
Provided for general discussion purposes only. This is not a survey product. This should not be used for authoritative definition of legal boundary, or property title.

Tract No.: MO-AD-042.200.540

Don Gibson

Exhibit B-272

Date Exported: Wednesday, December 20, 2017 1:28:27 PM





1 in = 800 ft



Legend

Proposed Transmission Line

Property Boundary

Adjacent Property Boundaries Proposed Easement

Provided for general discussion purposes only. This is not a survey product. This should not be used for authoritative definition of legal boundary, or property title.

Tract No.:

MO-AD-054.035

Don Gibson

Exhibit B-273

Date Exported: Wednesday, December 20, 2017 1:29:01 PM





1 in = 300 ft



Legend

Proposed Transmission Line

Property Boundary

Adjacent Property Boundaries

Provided for general discussion purposes only. This is not a survey product. This should not be used for authoritative definition of legal boundary, or property title.

Tract No.:

MO-AD-054.040

Mack Family Trust dated July 11, 1994

Exhibit B-274

Date Exported: Wednesday, December 20, 2017 1:29:11 PM





1 in = 300 ft



Legend

ſ,

Proposed Transmission Line -

Property Boundary

Adjacent Property Boundaries Proposed Easement

Provided for general discussion purposes only. This is not a survey product. This should not be used for authoritative definition of legal boundary, or property title.

Tract No.:

MO-AD-054.055

Mack Family Trust dated July 11, 1994

Exhibit B-275

Date Exported: Wednesday, December 20, 2017 1:29:18 PM





1 in = 900 ft



Legend

Proposed Transmission Line

Property Boundary

Adjacent Property Boundaries

Provided for general discussion purposes only. This is not a survey product. This should not be used for authoritative definition of legal boundary, or property title.

Tract No.:

MO-AD-807.000

William Reed Jonas

Exhibit B-276

Date Exported: Wednesday, December 20, 2017 2:12:28 PM





1 in = 400 ft



Legend

Proposed Transmission Line

Property Boundary

Adjacent Property Boundaries Proposed Easement

Provided for general discussion purposes only. This is not a survey product. This should not be used for authoritative definition of legal boundary, or property title.

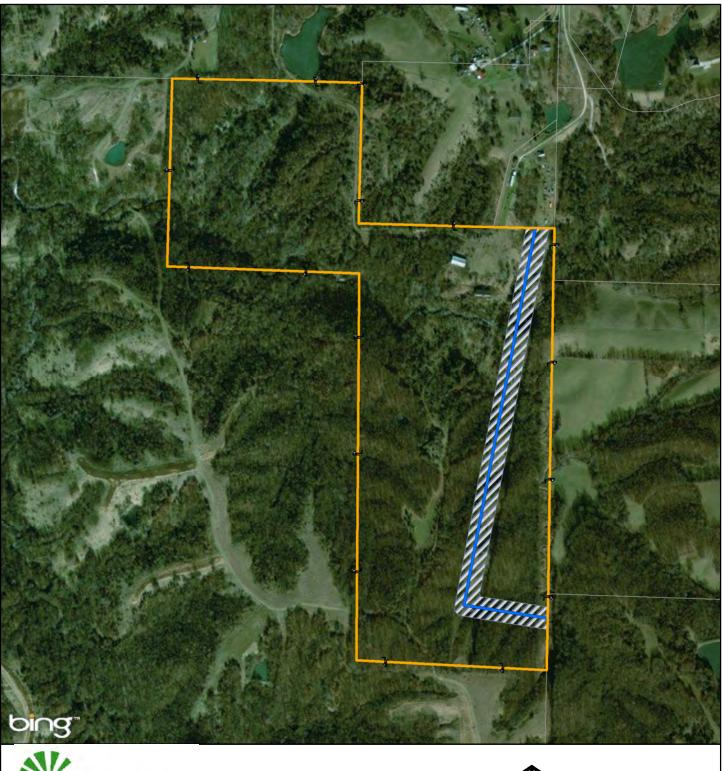
Tract No.:

MO-AD-808.000

Harry S. Jonas III

Exhibit B-277

Date Exported: Wednesday, December 20, 2017 2:12:45 PM





1 in = 600 ft



Tract No.: MO-AD-700.100

Birney Belfield

Exhibit B-278

Date Exported: Wednesday, December 20, 2017 1:42:40 PM

Legend

Proposed Transmission Line

Property Boundary

Adjacent Property Boundaries Proposed Easement

Provided for general discussion purposes only. This is not a survey product. This should not be used for authoritative definition of legal boundary, or property title.



Property Boundary Adjacent Property Boundaries

Proposed Easement

Provided for general discussion purposes only. This is not a survey product. This should not be used for authoritative definition of legal boundary, or property title.

Tract No.:

MO-AD-700.000

James W. Shoush

Exhibit B-279

Date Exported: Wednesday, December 20, 2017 1:42:06 PM



Legend

Proposed Transmission Line

Property Boundary

Adjacent Property Boundaries Proposed Easement

Provided for general discussion purposes only. This is not a survey product. This should not be used for authoritative definition of legal boundary, or property title.

Tract No.:

MO-AD-701.000

Stephen Bergman

Exhibit B-280

Date Exported: Wednesday, December 20, 2017 1:43:02 PM





1 in = 200 ft



Legend

Proposed Transmission Line

Property Boundary

Adjacent Property Boundaries Proposed Easement

Provided for general discussion purposes only. This is not a survey product. This should not be used for authoritative definition of legal boundary, or property title.

Tract No.:

MO-AD-702.000

Martha Jane Ogle

Exhibit B-281

Date Exported: Wednesday, December 20, 2017 1:43:48 PM

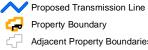




1 in = 200 ft



Legend



Property Boundary

Adjacent Property Boundaries

Proposed Easement

Provided for general discussion purposes only. This is not a survey product. This should not be used for authoritative definition of legal boundary, or property title.

Tract No.:

MO-AD-704.000

Stephen Bergman

Exhibit B-282

Date Exported: Wednesday, December 20, 2017 1:44:06 PM

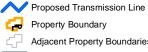




1 in = 200 ft



Legend



Property Boundary

Adjacent Property Boundaries Proposed Easement

Provided for general discussion purposes only. This is not a survey product. This should not be used for authoritative definition of legal boundary, or property title.

Tract No.:

MO-AD-705.000

Felix P. Adler

Exhibit B-283

Date Exported: Wednesday, December 20, 2017 1:44:26 PM





1 in = 300 ft



Legend

Proposed Transmission Line

Property Boundary

Adjacent Property Boundaries Proposed Easement

Provided for general discussion purposes only. This is not a survey product. This should not be used for authoritative definition of legal boundary, or property title.

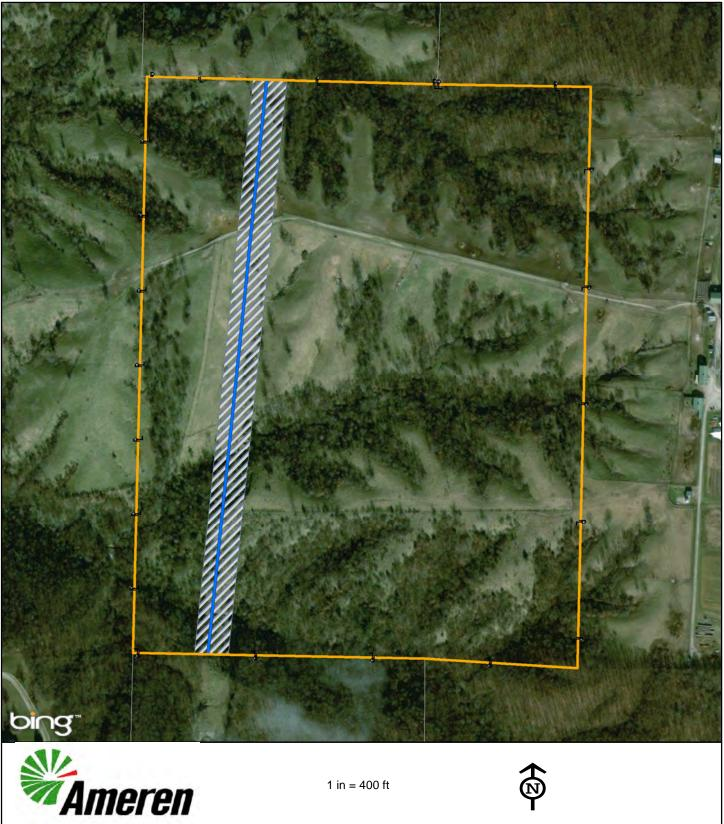
Tract No.:

MO-AD-706.000

Stephen Michael Brummit

Exhibit B-284

Date Exported: Wednesday, December 20, 2017 1:44:40 PM



Legend

Proposed Transmission Line

Property Boundary

Adjacent Property Boundaries Proposed Easement

Provided for general discussion purposes only. This is not a survey product. This should not be used for authoritative definition of legal boundary, or property title.

Tract No.: MO-AD-707.000

Truman State University

Exhibit B-285

Date Exported: Wednesday, December 20, 2017 1:46:52 PM



Legend



Property Boundary

Adjacent Property Boundaries Proposed Easement

Provided for general discussion purposes only. This is not a survey product. This should not be used for authoritative definition of legal boundary, or property title.

Tract No.:

MO-AD-708.000

Truman State University

Exhibit B-286

Date Exported: Wednesday, December 20, 2017 1:47:32 PM





1 in = 100 ft



Provided for general discussion purposes only. This is not a survey product. This should not be used for authoritative definition of legal boundary, or property title.

Tract No.:

MO-AD-709.000

Charles K. Gray

Exhibit B-287

Date Exported: Wednesday, December 20, 2017 1:49:37 PM

Legend

Proposed Transmission Line

Property Boundary

Adjacent Property Boundaries Proposed Easement





1 in = 200 ft



Legend

Proposed Transmission Line

Property Boundary Adjacent Property Boundaries

Proposed Easement

Provided for general discussion purposes only. This is not a survey product. This should not be used for authoritative definition of legal boundary, or property title.

Tract No.:

MO-AD-710.000

Thousand Hills Farm, Inc., a Missouri Corporation

Exhibit B-288

Date Exported: Wednesday, December 20, 2017 1:53:09 PM





1 in = 400 ft



Proposed Transmission Line

Legend

Property Boundary Adjacent Property Boundaries

Proposed Easement

Provided for general discussion purposes only. This is not a survey product. This should not be used for authoritative definition of legal boundary, or property title.


Tract No.:

MO-AD-711.000

Wayne McComb Jr.

Exhibit B-289

Date Exported: Wednesday, December 20, 2017 1:53:25 PM



Property Boundary .

Adjacent Property Boundaries

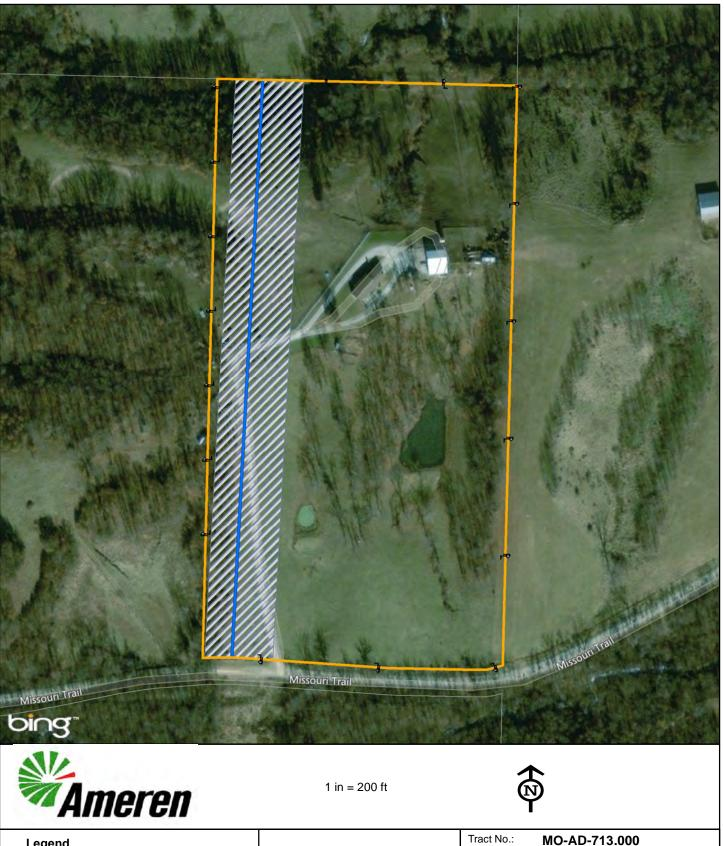
Proposed Easement

discussion purposes only. This is not a survey product. This should not be used for authoritative definition of legal boundary, or property title.

Timothy D. Webber

Exhibit B-290

Date Exported: Wednesday, December 20, 2017 1:53:44 PM



Legend

Proposed Transmission Line

Property Boundary


Adjacent Property Boundaries Proposed Easement

Provided for general discussion purposes only. This is not a survey product. This should not be used for authoritative definition of legal boundary, or property title.

Frank Grgurich

Exhibit B-291

Date Exported: Wednesday, December 20, 2017 1:54:07 PM



Legend

Proposed Transmission Line

Property Boundary

Adjacent Property Boundaries Proposed Easement

Provided for general discussion purposes only. This is not a survey product. This should not be used for authoritative definition of legal boundary, or property title.

Tract No.: MO-AD-714.000

Frank Grgurich

Exhibit B-292

Date Exported: Wednesday, December 20, 2017 1:54:28 PM



Date Exported: Wednesday, December 20, 2017 1:54:48 PM



Proposed Easement

Exhibit B-294

Date Exported: Wednesday, December 20, 2017 1:55:17 PM



Legend

V Proposed Transmission Line -

Property Boundary

Adjacent Property Boundaries Proposed Easement

Provided for general discussion purposes only. This is not a survey product. This should not be used for authoritative definition of legal boundary, or property title.

Doris Von Sooston

Exhibit B-295

Date Exported: Wednesday, December 20, 2017 1:55:34 PM



Proposed Easement

Exhibit B-296

Date Exported: Wednesday, December 20, 2017 1:55:51 PM



Proposed Transmission LineProperty Boundary

Property Boundary

Adjacent Property Boundaries

This is not a survey product. This should not be used for authoritative definition of legal boundary, or property title.

Linda Sue Alertsen

Exhibit B-297

Date Exported: Wednesday, December 20, 2017 1:56:05 PM



Proposed Easement

Exhibit B-298

Date Exported: Wednesday, December 20, 2017 1:56:22 PM





1 in = 300 ft



Tract No.:

MO-AD-721.000

Charles Mark Golden

Exhibit B-299

Date Exported: Wednesday, December 20, 2017 1:56:36 PM

Proposed Transmission Line

Legend

Property Boundary

Adjacent Property Boundaries Proposed Easement

Provided for general discussion purposes only. This is not a survey product. This should not be used for authoritative definition of legal boundary, or property title.





1 in = 200 ft



Tract No .:

MO-AD-722.000

City of Kirksville

Exhibit B-300

Date Exported: Wednesday, December 20, 2017 1:56:58 PM

Proposed Transmission Line

Legend

Property Boundary

Adjacent Property Boundaries

Provided for general discussion purposes only. This is not a survey product. This should not be used for authoritative definition of legal boundary, or property title.