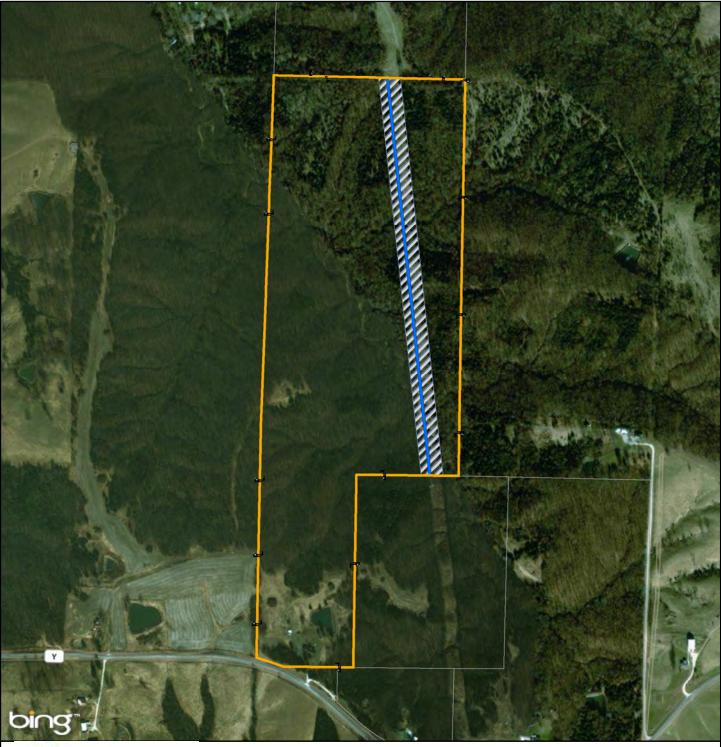


Date Exported: Wednesday, December 20, 2017 3:38:30 PM



Date Exported: Wednesday, December 20, 2017 3:39:17 PM





1 in = 700 ft



Legend

Proposed Transmission Line

Property Boundary Adjacent Property Boundaries

Proposed Easement

Provided for general discussion purposes only. This is not a survey product. This should not be used for authoritative definition of legal boundary, or property title. Tract No.:

MO-SC-709.000

The VanBibber Living Trust, dated August 17, 1999, and any Amendments thereof Exhibit B-353

Date Exported: Wednesday, December 20, 2017 3:39:41 PM



Legend

Proposed Transmission Line

Property Boundary

Adjacent Property Boundaries Proposed Easement

Provided for general discussion purposes only. This is not a survey product. This should not be used for authoritative definition of legal boundary, or property title.

Tract No.: MO-SC-710.000

Nevins Family Farm, LLC, a Missouri Limited Liability Company

Exhibit B-354

Date Exported: Wednesday, December 20, 2017 3:40:04 PM





1 in = 300 ft



Legend

Proposed Transmission Line

Property Boundary

Adjacent Property Boundaries

Proposed Easement

Provided for general discussion purposes only. This is not a survey product. This should not be used for authoritative definition of legal boundary, or property title. Tract No .:

MO-SC-711.000

Nevins Family Farm, LLC, a Missouri Limited Liability Company

Exhibit B-355

Date Exported: Wednesday, December 20, 2017 3:40:36 PM





1 in = 300 ft



Legend

Proposed Transmission Line

Property Boundary

Adjacent Property Boundaries Proposed Easement

Provided for general discussion purposes only. This is not a survey product. This should not be used for authoritative definition of legal boundary, or property title.

Tract No.:

MO-SC-712.000

Margaret I. Sapp

Exhibit B-356

Date Exported: Wednesday, December 20, 2017 3:41:17 PM



Legend



Property Boundary

Adjacent Property Boundaries Proposed Easement

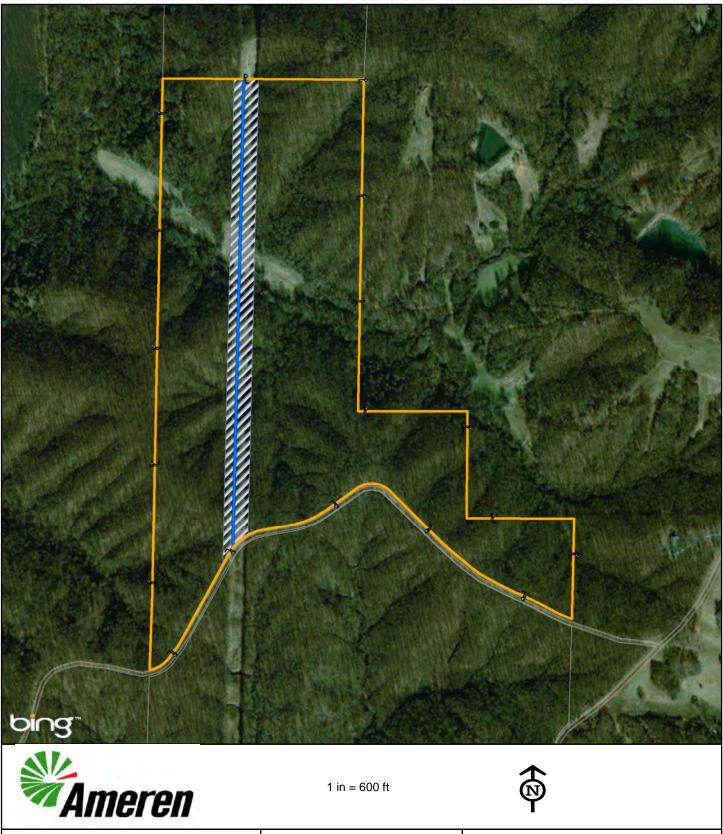
Provided for general discussion purposes only. This is not a survey product. This should not be used for authoritative definition of legal boundary, or property title.

Tract No.: MO-SC-713.000

Jerry Carey

Exhibit B-357

Date Exported: Wednesday, December 20, 2017 3:41:36 PM



Legend

Proposed Transmission Line

Property Boundary

Adjacent Property Boundaries Proposed Easement

Provided for general discussion purposes only. This is not a survey product. This should not be used for authoritative definition of legal boundary, or property title.


Tract No.:

MO-SC-714.000

Jerry Carey

Exhibit B-358

Date Exported: Wednesday, December 20, 2017 3:42:02 PM



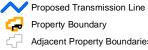




1 in = 600 ft



Legend



Property Boundary

Adjacent Property Boundaries

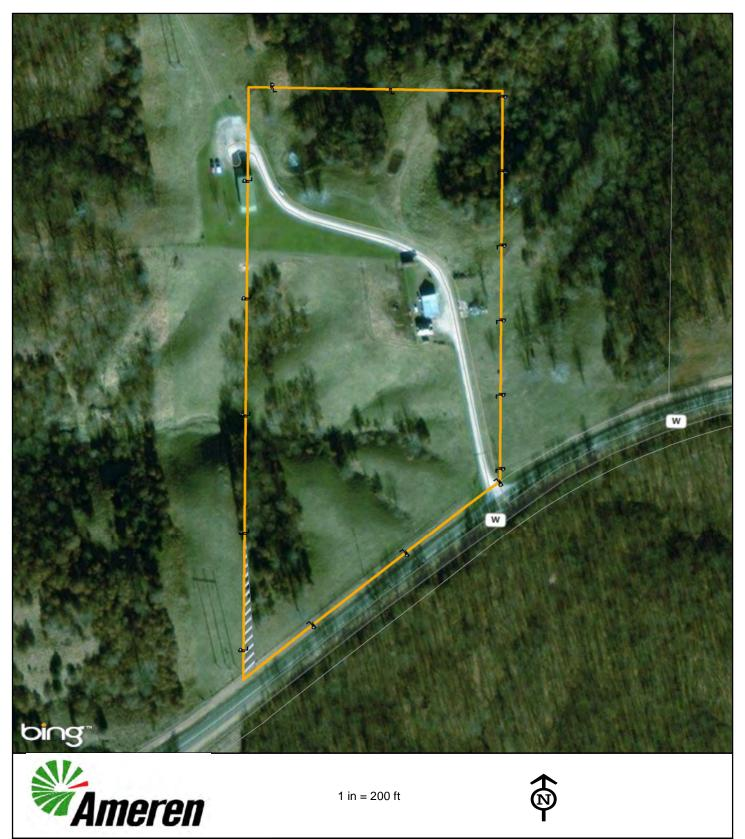
Proposed Easement

Provided for general discussion purposes only. This is not a survey product. This should not be used for authoritative definition of legal boundary, or property title. Tract No.:

MO-SC-716.000

Kathy R. Jamison, Trustee of the Kathy R. Jamison Revocable Living Trust Exhibit B-360

Date Exported: Wednesday, December 20, 2017 3:42:44 PM



Legend Proposed Transmission Line

Property Boundary

Adjacent Property Boundaries Proposed Easement

Provided for general discussion purposes only. This is not a survey product. This should not be used for authoritative definition of legal boundary, or property title.

Tract No.:

MO-SC-717.000

James Tyson March

Exhibit B-361

Date Exported: Wednesday, December 20, 2017 3:43:09 PM





1 in = 700 ft



Provided for general discussion purposes only. This is not a survey product. This should not be used for authoritative definition of legal boundary, or property title.

Tract No.:

MO-SC-718.000

Douglas R. Hopkins

Exhibit B-362

Date Exported: Wednesday, December 20, 2017 3:43:22 PM

Legend

Proposed Transmission Line

Property Boundary

Adjacent Property Boundaries Proposed Easement

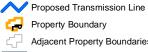




1 in = 400 ft



Legend



Property Boundary

Adjacent Property Boundaries Proposed Easement

Provided for general discussion purposes only. This is not a survey product. This should not be used for authoritative definition of legal boundary, or property title.


Tract No.:

MO-SC-719.000

Louise Bushnell

Exhibit B-363

Date Exported: Wednesday, December 20, 2017 3:43:45 PM





1 in = 200 ft



Legend

Proposed Transmission Line -

Property Boundary

Adjacent Property Boundaries Proposed Easement

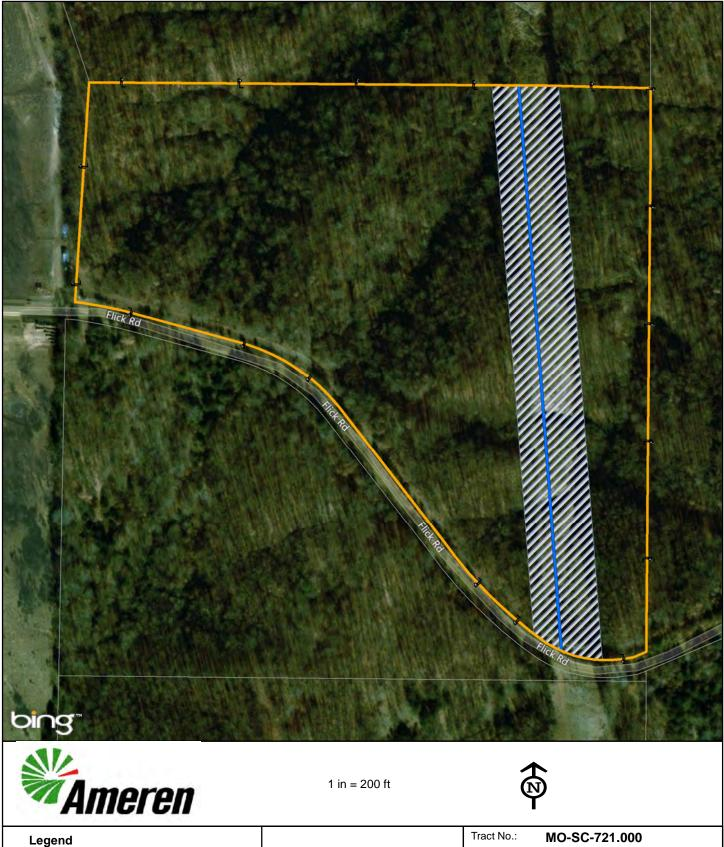
Provided for general discussion purposes only. This is not a survey product. This should not be used for authoritative definition of legal boundary, or property title. Tract No.:

MO-SC-720.000

James S. Fink

Exhibit B-364

Date Exported: Wednesday, December 20, 2017 3:44:14 PM



Proposed Transmission Line Property Boundary -

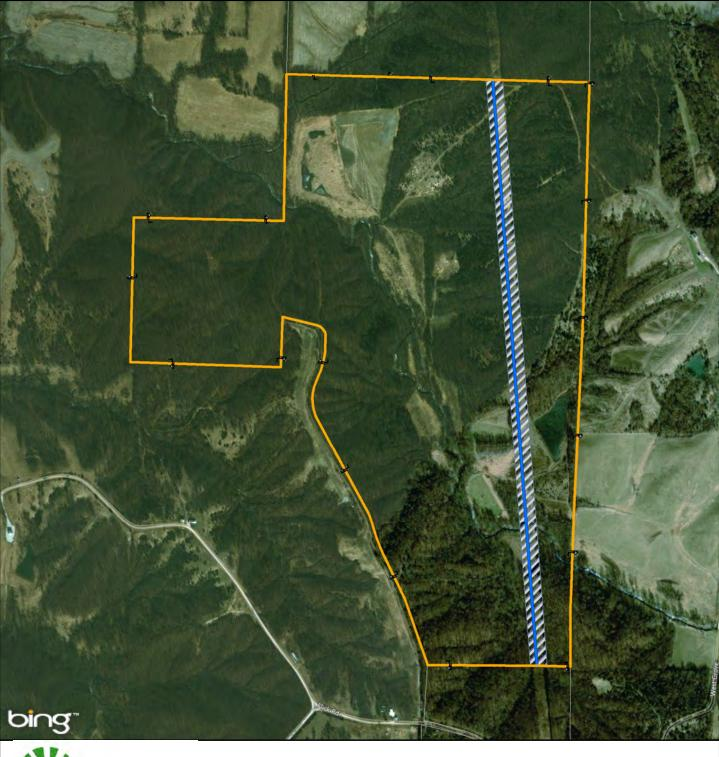
Adjacent Property Boundaries Proposed Easement

Provided for general discussion purposes only. This is not a survey product. This should not be used for authoritative definition of legal boundary, or property title.

James S. Fink

Exhibit B-365

Date Exported: Wednesday, December 20, 2017 3:44:45 PM





1 in = 900 ft



Legend

Proposed Transmission Line

Property Boundary

Adjacent Property Boundaries Proposed Easement

Provided for general discussion purposes only. This is not a survey product. This should not be used for authoritative definition of legal boundary, or property title.

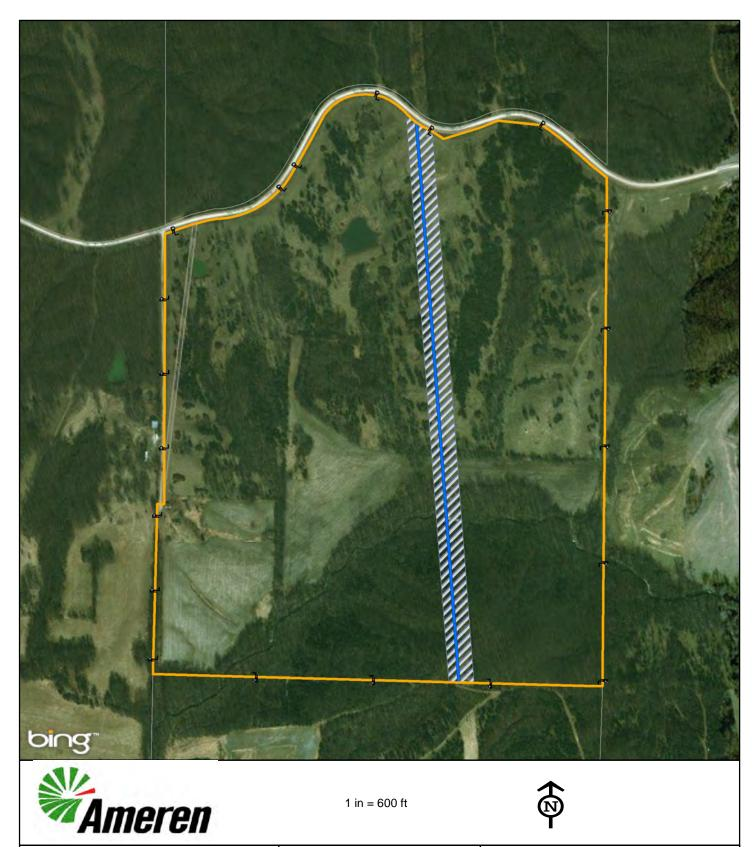
Tract No.:

MO-SC-722.000

Susquehanna Bank PA

Exhibit B-366

Date Exported: Wednesday, December 20, 2017 3:45:04 PM



Legend

Proposed Transmission Line

Property Boundary

Adjacent Property Boundaries Proposed Easement

Provided for general discussion purposes only. This is not a survey product. This should not be used for authoritative definition of legal boundary, or property title.

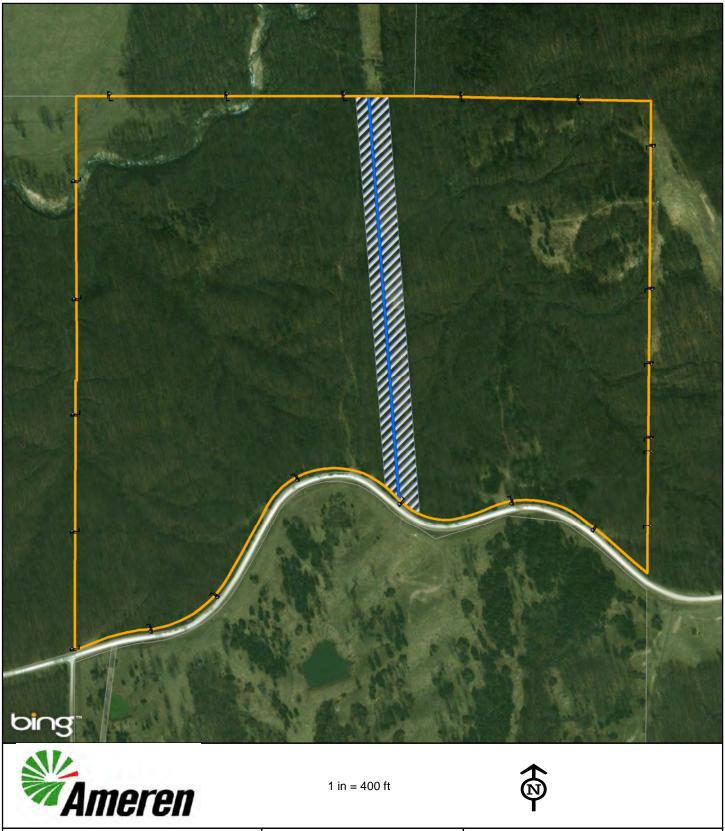
Tract No.:

MO-SC-723.000

McCartney Land & Cattle Company, L.L.C

Exhibit B-367

Date Exported: Wednesday, December 20, 2017 3:45:29 PM



Legend

Proposed Transmission Line

Property Boundary

Adjacent Property Boundaries Proposed Easement

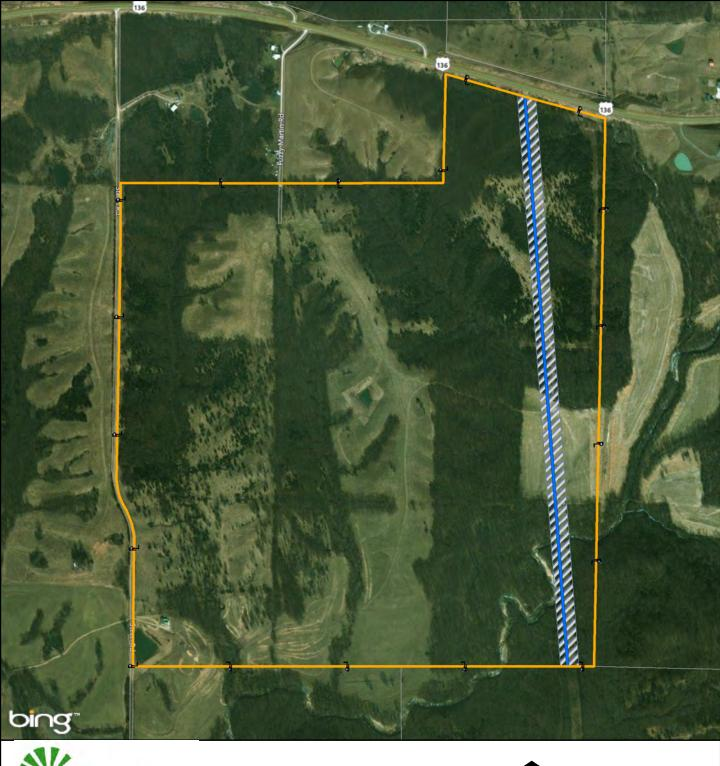
Provided for general discussion purposes only. This is not a survey product. This should not be used for authoritative definition of legal boundary, or property title.

Tract No.: MO-SC-724.000

McCartney Land & Cattle Company, L.L.C

Exhibit B-368

Date Exported: Wednesday, December 20, 2017 3:45:45 PM





1 in = 800 ft



Legend



Property Boundary

Adjacent Property Boundaries Proposed Easement

Provided for general discussion purposes only. This is not a survey product. This should not be used for authoritative definition of legal boundary, or property title.

Tract No.:

MO-SC-725.000

McCartney Land & Cattle Company, L.L.C

Exhibit B-369

Date Exported: Wednesday, December 20, 2017 3:46:21 PM





1 in = 200 ft



Proposed Transmission Line
Property Boundary

Legend

Adjacent Property Boundaries

Provided for general discussion purposes only. This is not a survey product. This should not be used for authoritative definition of legal boundary, or property title. Tract No.:

MO-SC-726.000

John J. Monroe

Exhibit B-370

Date Exported: Wednesday, December 20, 2017 3:46:47 PM



Legend

Proposed Transmission Line

Property Boundary

Adjacent Property Boundaries Proposed Easement

Provided for general discussion purposes only. This is not a survey product. This should not be used for authoritative definition of legal boundary, or property title.

Tract No.:

MO-SC-727.000

John J. Monroe

Exhibit B-371

Date Exported: Wednesday, December 20, 2017 3:47:27 PM





1 in = 400 ft



Legend

Proposed Transmission Line

Property Boundary Adjacent Property Boundaries

Proposed Easement

Provided for general discussion purposes only. This is not a survey product. This should not be used for authoritative definition of legal boundary, or property title.

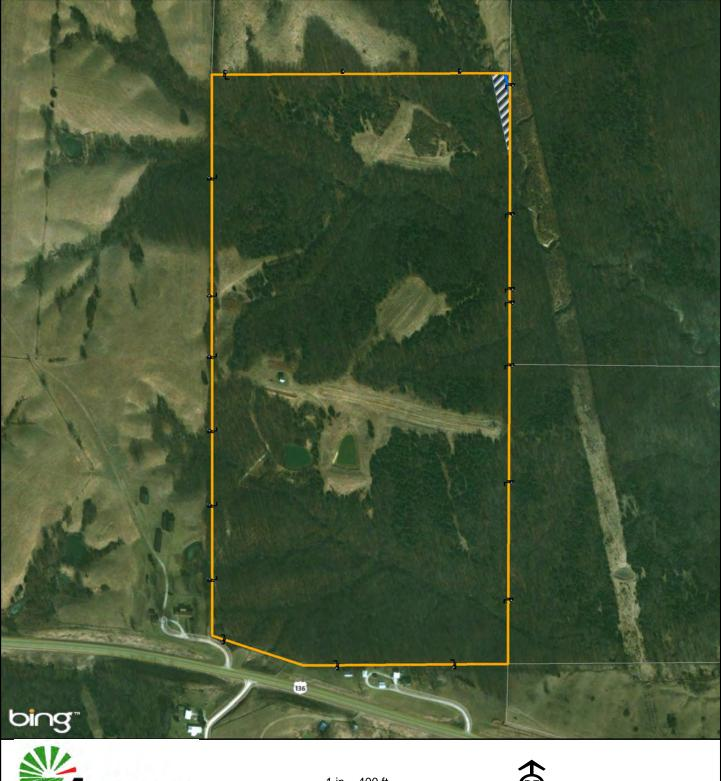
Tract No.:

MO-SC-728.000

John Riemersma

Exhibit B-372

Date Exported: Wednesday, December 20, 2017 3:47:46 PM

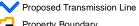




1 in = 400 ft



Legend



Property Boundary

Adjacent Property Boundaries Proposed Easement

Provided for general discussion purposes only. This is not a survey product. This should not be used for authoritative definition of legal boundary, or property title.

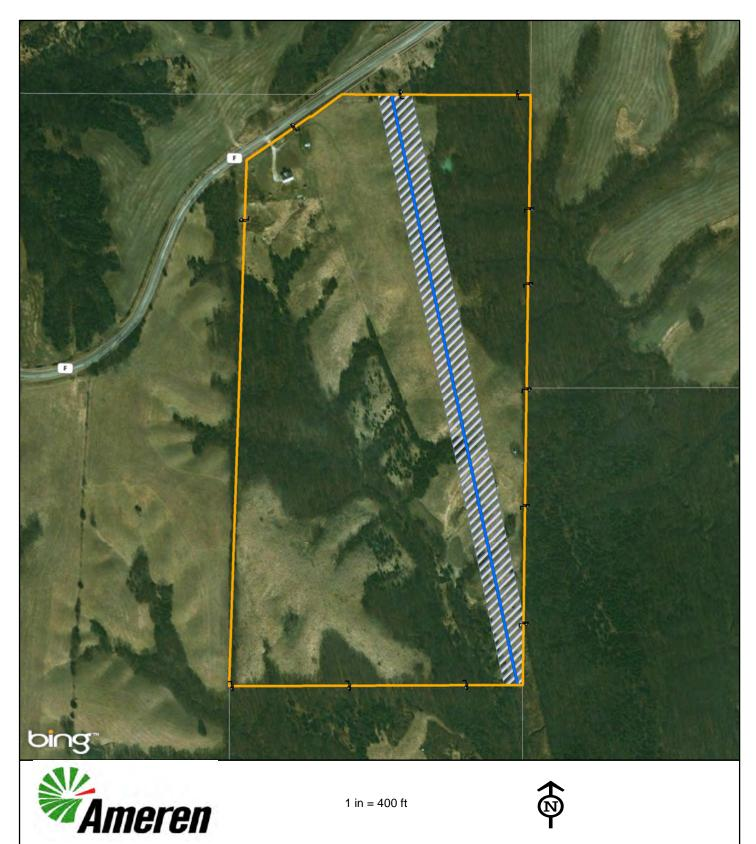
Tract No.:

MO-SC-729.000

Ronald Oliver

Exhibit B-373

Date Exported: Wednesday, December 20, 2017 3:48:18 PM



Legend

Proposed Transmission Line

Property Boundary

Adjacent Property Boundaries Proposed Easement

Provided for general discussion purposes only. This is not a survey product. This should not be used for authoritative definition of legal boundary, or property title.

Tract No.:

MO-SC-730.000

Kalie Kelso

Exhibit B-374

Date Exported: Wednesday, December 20, 2017 3:48:34 PM



Proposed Easement

Exhibit B-375

Date Exported: Wednesday, December 20, 2017 3:48:52 PM



Legend

Proposed Transmission Line

Property Boundary

Adjacent Property Boundaries Proposed Easement

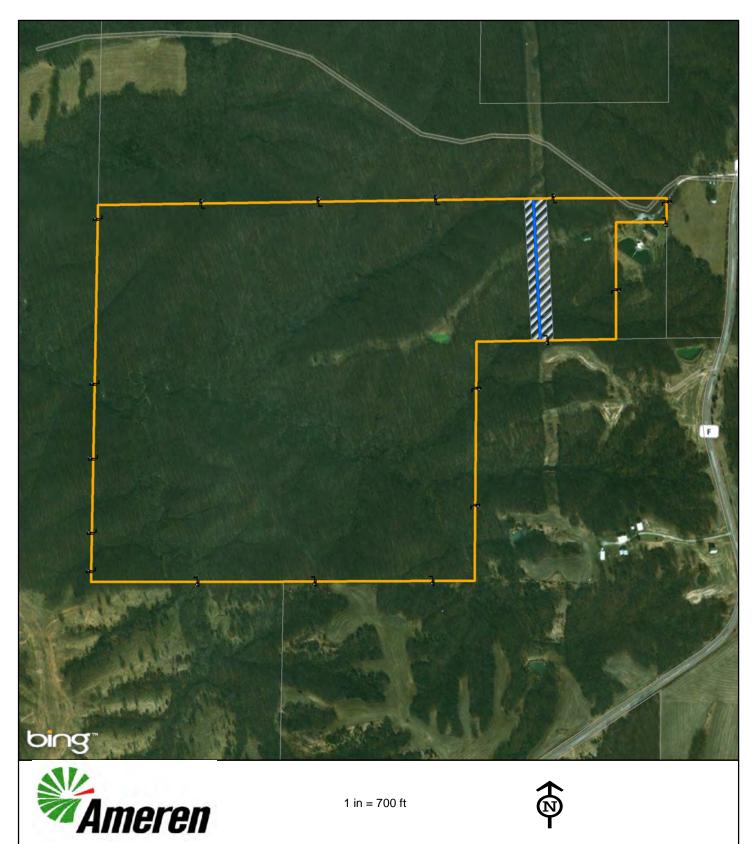
Provided for general discussion purposes only. This is not a survey product. This should not be used for authoritative definition of legal boundary, or property title.

Tract No.: MO-SC-732.000

Troy Wagner Investments, Inc., a Louisiana Corporation

Exhibit B-376

Date Exported: Wednesday, December 20, 2017 3:49:16 PM



Legend

Proposed Transmission Line

Property Boundary

Adjacent Property Boundaries

Provided for general discussion purposes only. This is not a survey product. This should not be used for authoritative definition of legal boundary, or property title.

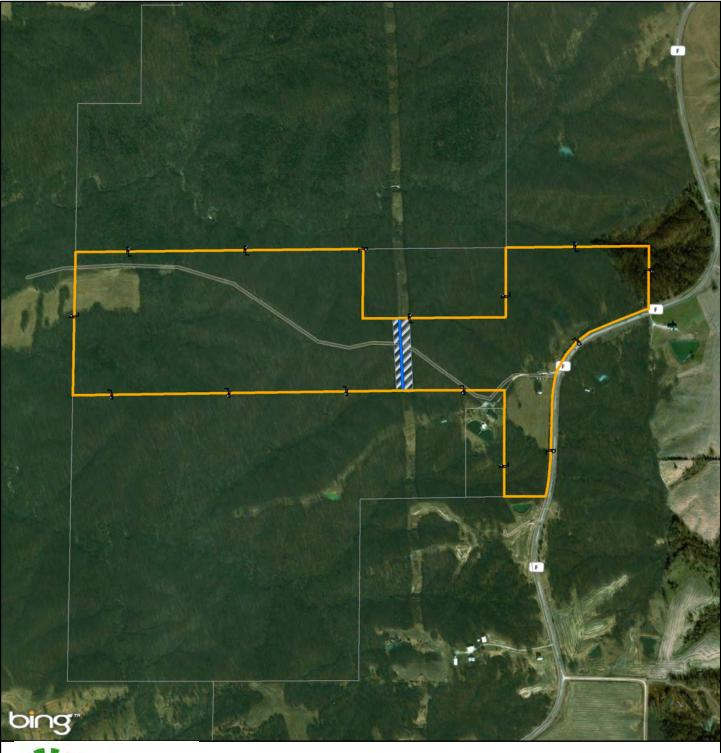
Tract No.:

MO-SC-733.000

Joan Webster

Exhibit B-377

Date Exported: Wednesday, December 20, 2017 3:49:48 PM





1 in = 900 ft



Proposed Transmission Line

Legend

Property Boundary

Adjacent Property Boundaries Proposed Easement

Provided for general discussion purposes only. This is not a survey product. This should not be used for authoritative definition of legal boundary, or property title.

Tract No.:

MO-SC-734.000

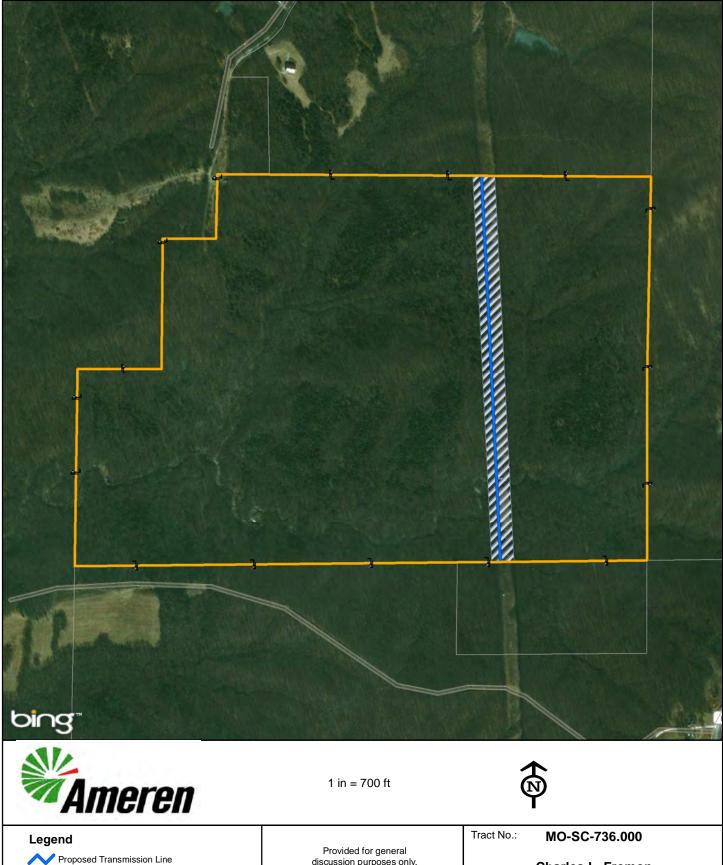
Charles L. Fremon

Exhibit B-378

Date Exported: Wednesday, December 20, 2017 3:50:10 PM



Date Exported: Wednesday, December 20, 2017 3:50:31 PM



discussion purposes only. This is not a survey product. This should not be used for authoritative definition of legal boundary, or property title.

Property Boundary

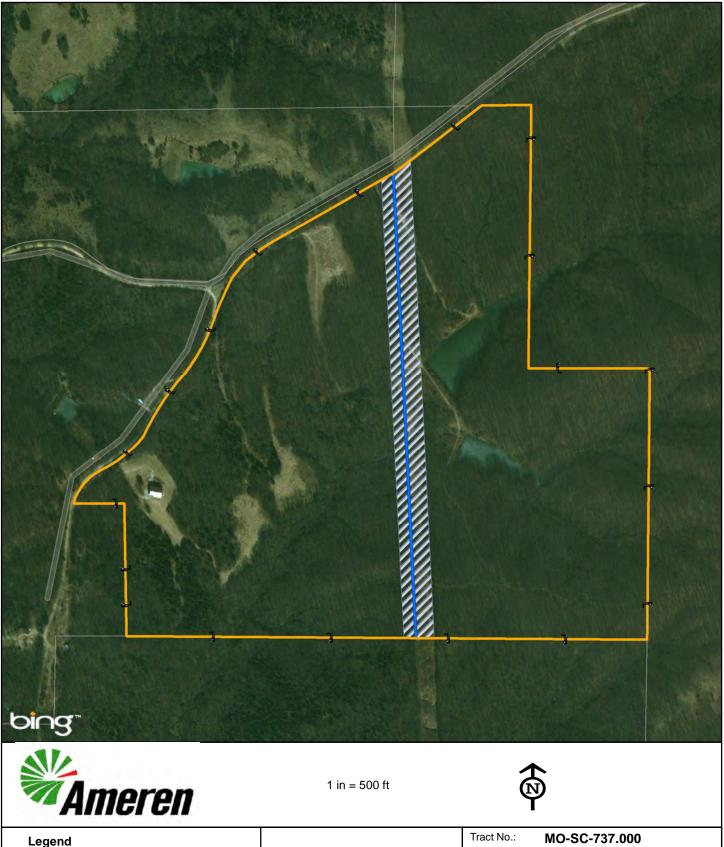
Proposed Easement

Adjacent Property Boundaries

Charles L. Fremon

Exhibit B-380

Date Exported: Wednesday, December 20, 2017 3:51:03 PM



Proposed Transmission Line Property Boundary

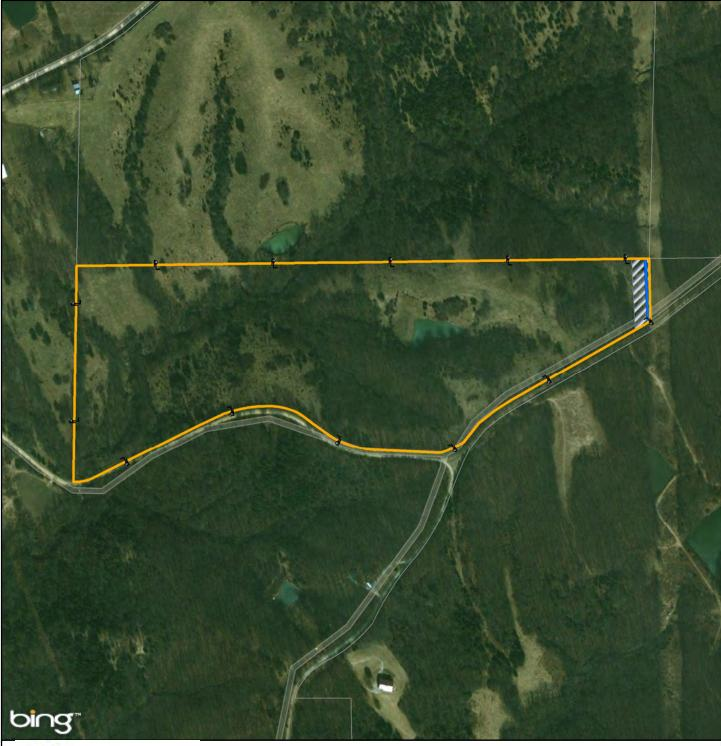
Adjacent Property Boundaries Proposed Easement

Provided for general discussion purposes only. This is not a survey product. This should not be used for authoritative definition of legal boundary, or property title.

Diane Marie Reynolds

Exhibit B-381

Date Exported: Wednesday, December 20, 2017 3:51:21 PM





1 in = 400 ft



Proposed Transmission Line

Property Boundary

Legend

Adjacent Property Boundaries

Provided for general discussion purposes only. This is not a survey product. This should not be used for authoritative definition of legal boundary, or property title. Tract No .:

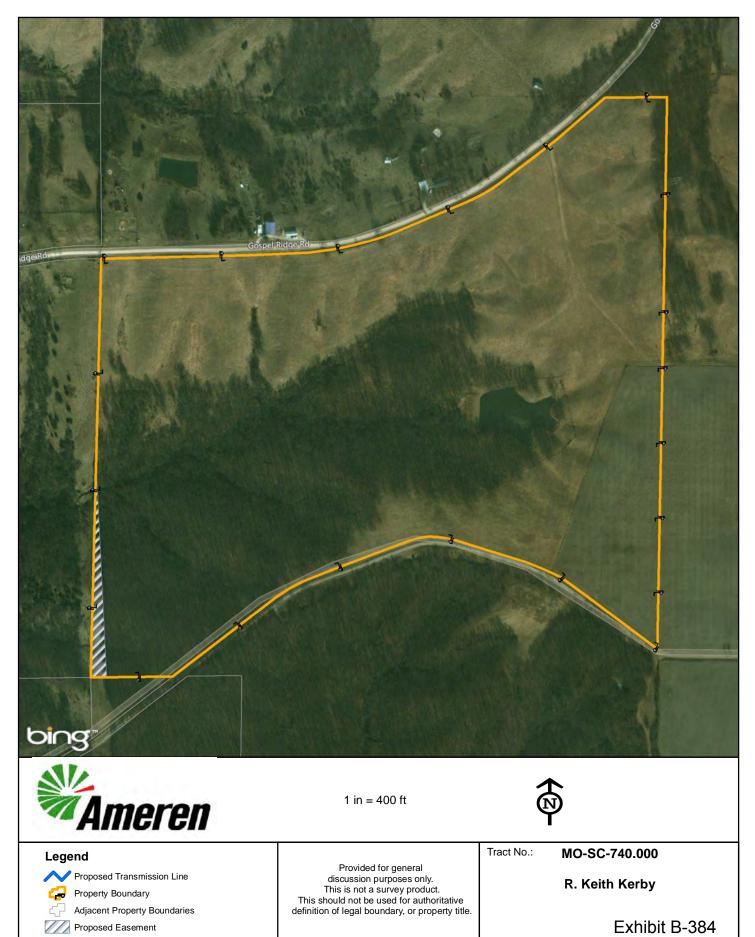
MO-SC-738.000

Zeldia I. Lewis

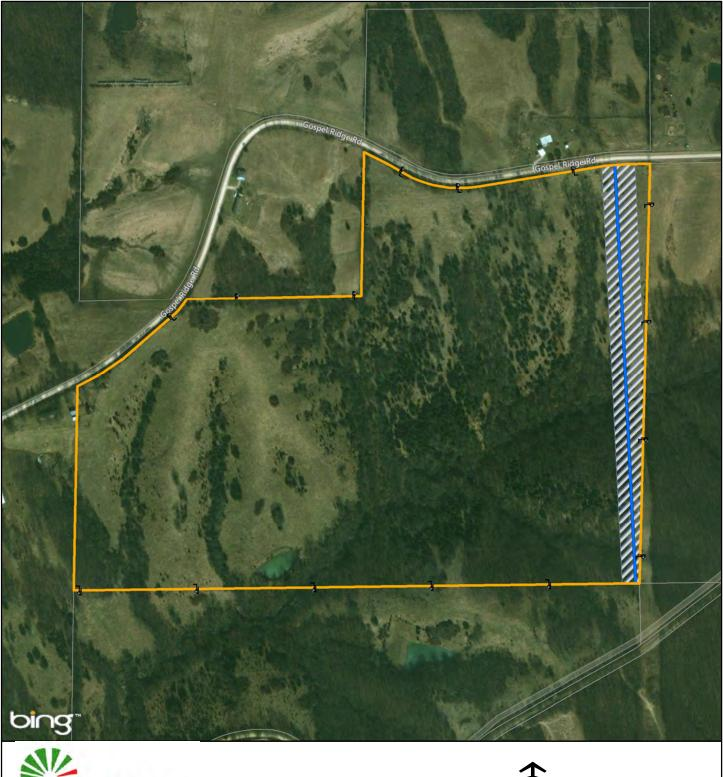
Exhibit B-382

Date Exported: Wednesday, December 20, 2017 3:51:56 PM





Date Exported: Wednesday, December 20, 2017 3:52:32 PM





1 in = 400 ft



Legend

Proposed Transmission Line

Property Boundary

Adjacent Property Boundaries Proposed Easement

Provided for general discussion purposes only. This is not a survey product. This should not be used for authoritative definition of legal boundary, or property title.

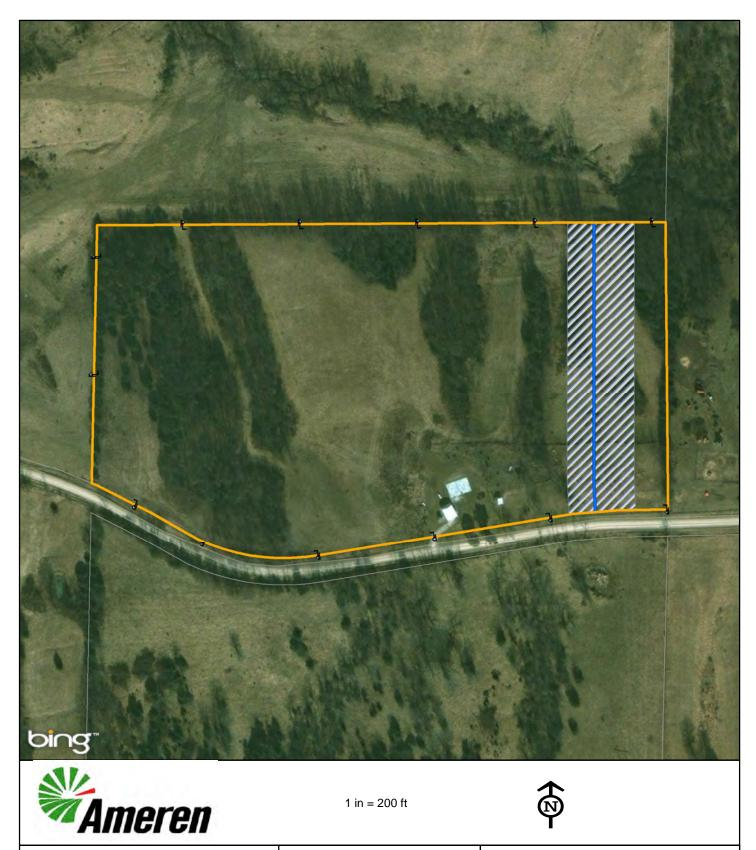
Tract No.:

MO-SC-741.000

William J Lewis

Exhibit B-385

Date Exported: Wednesday, December 20, 2017 3:52:46 PM



Legend

Proposed Transmission Line

Property Boundary

Adjacent Property Boundaries Proposed Easement

Provided for general discussion purposes only. This is not a survey product. This should not be used for authoritative definition of legal boundary, or property title.

Tract No.:

MO-SC-742.000

Frederick William Gerdeman

Exhibit B-386

Date Exported: Wednesday, December 20, 2017 3:53:00 PM



Proposed Transmission Line

Property Boundary

Adjacent Property Boundaries Proposed Easement

Provided for general discussion purposes only. This is not a survey product. This should not be used for authoritative definition of legal boundary, or property title.

Theckla M Triplett

Exhibit B-387

Date Exported: Wednesday, December 20, 2017 3:53:27 PM



Proposed Transmission Line
Property Boundary
Adjacent Property Boundaries

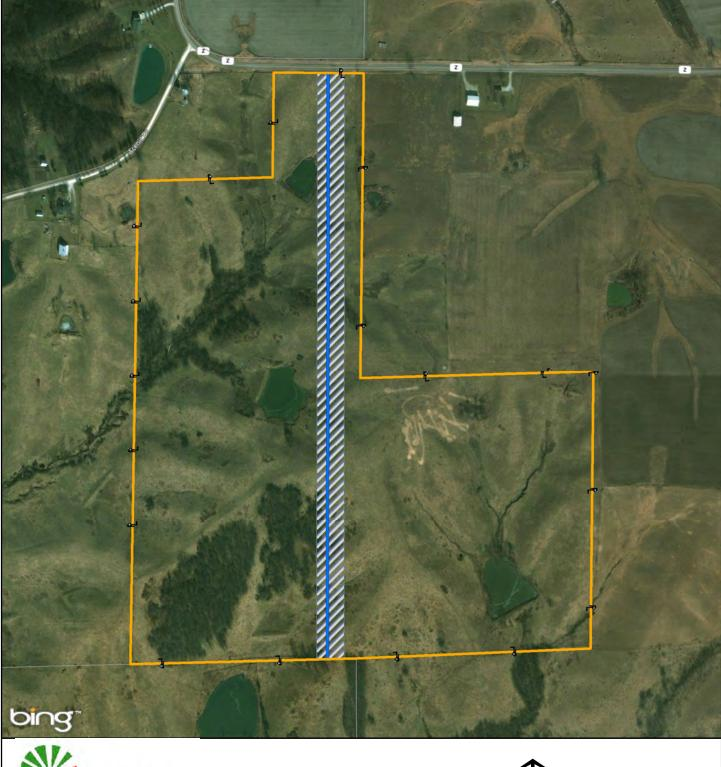
Proposed Easement

Provided for general discussion purposes only. This is not a survey product. This should not be used for authoritative definition of legal boundary, or property title.

Manley Smyser

Exhibit B-388

Date Exported: Wednesday, December 20, 2017 3:53:37 PM





Legend

1 in = 500 ft



Tract No.:

MO-SC-056.000

James Gordon Ford

Property Boundary Adjacent Property Boundaries

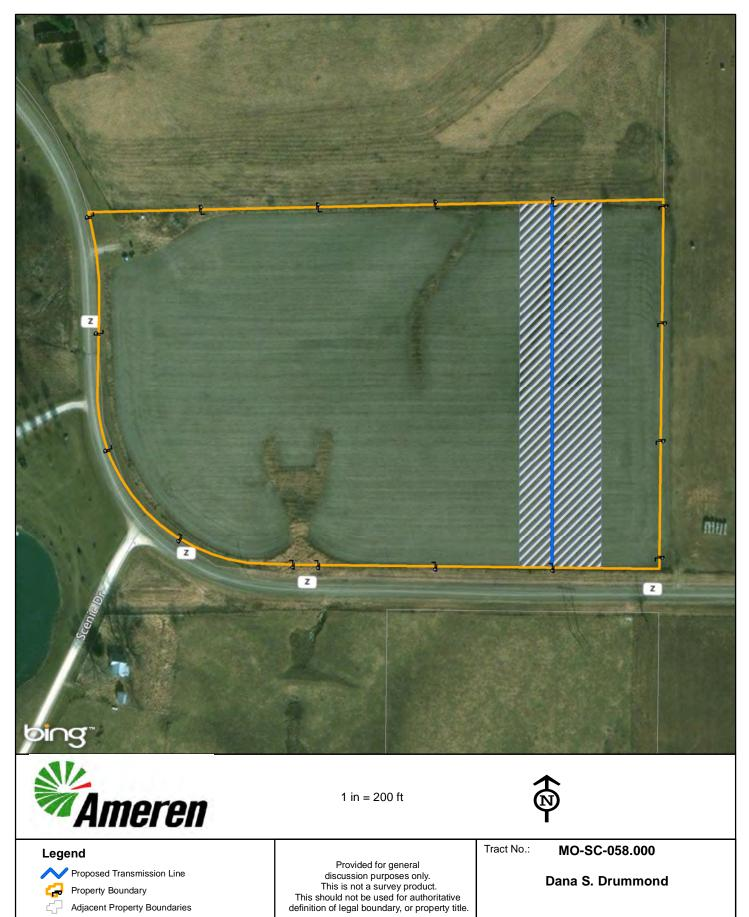
Proposed Easement

Proposed Transmission Line

Provided for general discussion purposes only. This is not a survey product. This should not be used for authoritative definition of legal boundary, or property title.

Exhibit B-389

Date Exported: Wednesday, December 20, 2017 3:30:52 PM



Proposed Easement

Date Exported: Wednesday, December 20, 2017 3:31:32 PM





1 in = 300 ft



Tract No.: **MO-SC-060.000**

Proposed Transmission Line

Legend

Property Boundary Adjacent Property Boundaries

Proposed Easement

Provided for general discussion purposes only. This is not a survey product. This should not be used for authoritative definition of legal boundary, or property title.

Margaret A. Kaden

Exhibit B-391

Date Exported: Wednesday, December 20, 2017 3:31:57 PM





1 in = 600 ft



Tract No.:

MO-SC-061.000

John E. Ballanger Jr.

Property Boundary

Legend

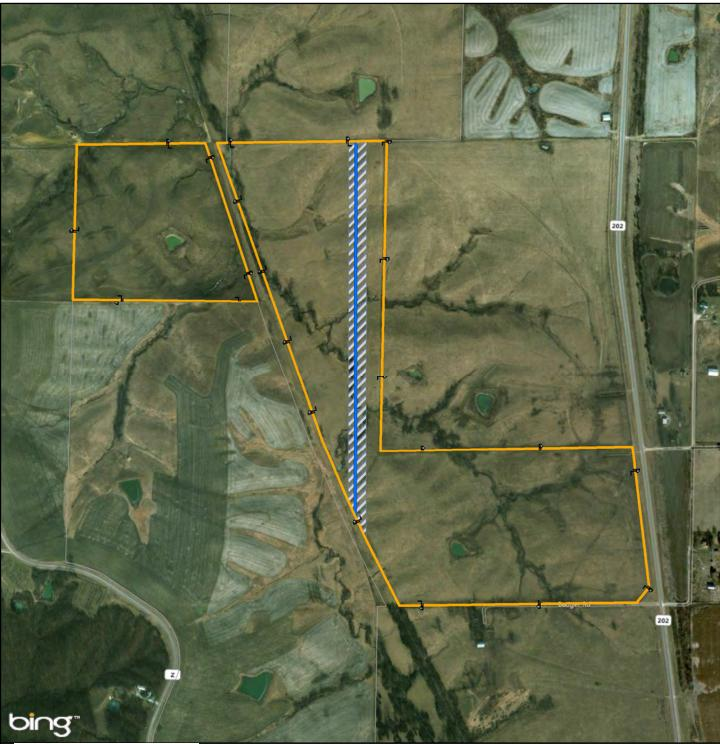
Adjacent Property Boundaries

Proposed Transmission Line

Provided for general discussion purposes only. This is not a survey product. This should not be used for authoritative definition of legal boundary, or property title.

Exhibit B-392

Date Exported: Wednesday, December 20, 2017 3:32:12 PM





1 in = 800 ft



Legend

Proposed Transmission Line

Property Boundary

Adjacent Property Boundaries Proposed Easement

Provided for general discussion purposes only. This is not a survey product. This should not be used for authoritative definition of legal boundary, or property title.

Tract No.:

MO-SC-061.100

John E. Ballanger Jr.

Exhibit B-393

Date Exported: Wednesday, December 20, 2017 3:32:36 PM



Date Exported: Wednesday, December 20, 2017 3:32:56 PM



Proposed Easement

Exhibit B-395

Date Exported: Wednesday, December 20, 2017 3:33:22 PM





1 in = 400 ft



Provided for general discussion purposes only. This is not a survey product. This should not be used for authoritative definition of legal boundary, or property title.

Tract No.:

MO-SC-064.000

Bruce A. Probasco

Exhibit B-396

Date Exported: Wednesday, December 20, 2017 3:33:43 PM

Proposed Transmission Line

Legend

Property Boundary

Adjacent Property Boundaries Proposed Easement





1 in = 700 ft



Tract No.:

MO-SC-065.000

Jack Allen Beeler

Property Boundary

Legend

Adjacent Property Boundaries

Proposed Transmission Line

Provided for general discussion purposes only. This is not a survey product. This should not be used for authoritative definition of legal boundary, or property title.

Exhibit B-397

Date Exported: Wednesday, December 20, 2017 3:34:00 PM





1 in = 400 ft



Tract No.:

MO-SC-066.000

Jack Allen Beeler

Property Boundary

Legend

Adjacent Property Boundaries

Proposed Transmission Line

Provided for general discussion purposes only. This is not a survey product. This should not be used for authoritative definition of legal boundary, or property title.

Exhibit B-398

Date Exported: Wednesday, December 20, 2017 3:34:16 PM