



1 in = 400 ft



Legend

Proposed Transmission Line

Property Boundary

Adjacent Property Boundaries Proposed Easement

Provided for general discussion purposes only. This is not a survey product. This should not be used for authoritative definition of legal boundary, or property title.

Tract No.:

MO-MA-607.000

Patrcia D. Harlan Revocable Trust, dated August 4, 2011

Exhibit B-51

Date Exported: Wednesday, December 20, 2017 3:20:15 PM





1 in = 200 ft



Legend

Proposed Transmission Line

Property Boundary

Adjacent Property Boundaries Proposed Easement

Provided for general discussion purposes only. This is not a survey product. This should not be used for authoritative definition of legal boundary, or property title.

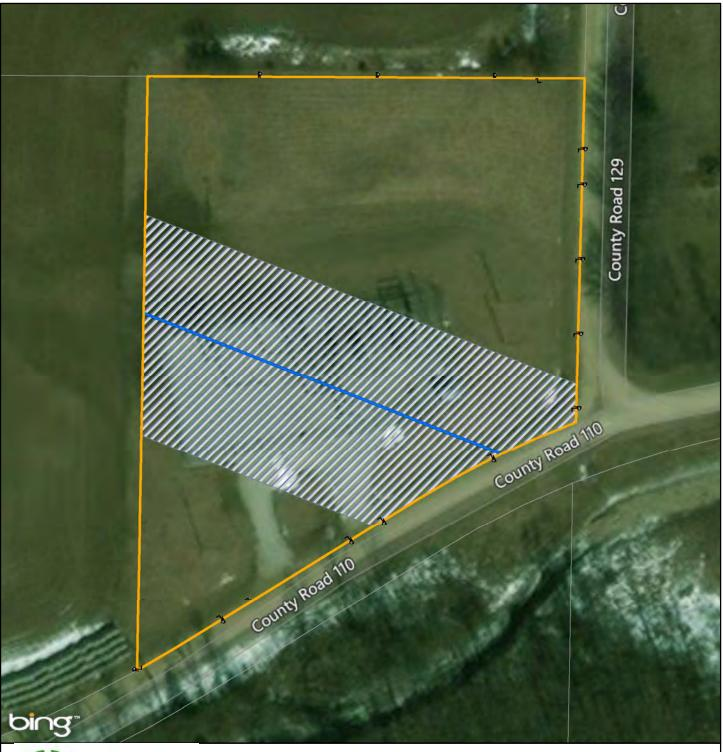
Tract No.:

MO-MA-608.000

Sheryl Ann Bevill-Stratton Trust

Exhibit B-52

Date Exported: Wednesday, December 20, 2017 3:20:30 PM





1 in = 70 ft



Legend

ſ .

Proposed Transmission Line -

Property Boundary

Adjacent Property Boundaries Proposed Easement

Provided for general discussion purposes only. This is not a survey product. This should not be used for authoritative definition of legal boundary, or property title. Tract No.:

MO-MA-609.000

Northeast Missouri Electric Power Cooperative

Exhibit B-53

Date Exported: Wednesday, December 20, 2017 3:21:04 PM

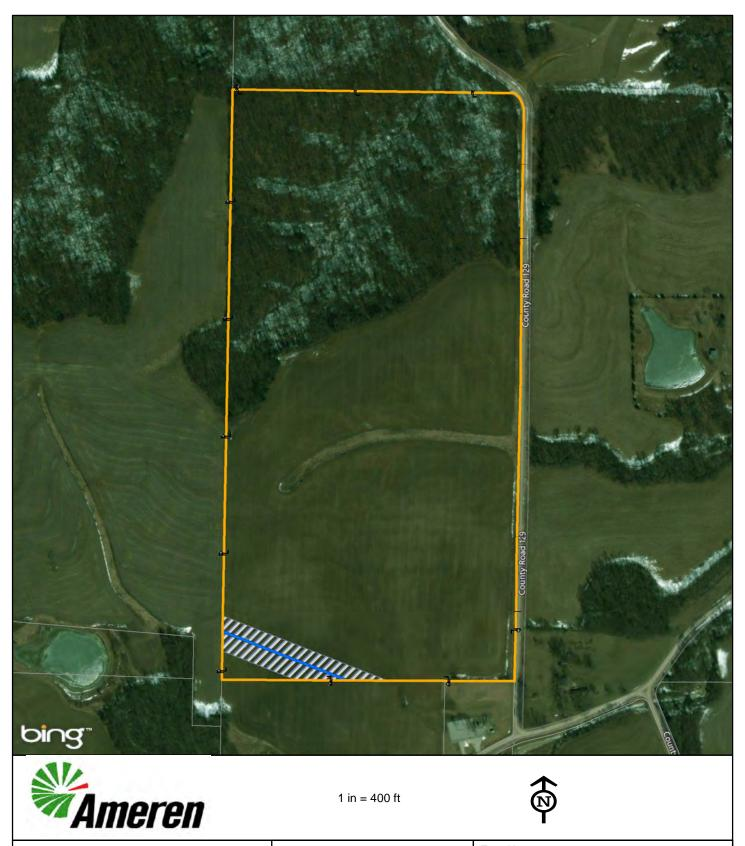


Adjacent Property Boundaries

Proposed Easement

Exhibit B-54

Date Exported: Wednesday, December 20, 2017 3:21:24 PM



Legend

Proposed Transmission Line

Property Boundary

Adjacent Property Boundaries Proposed Easement

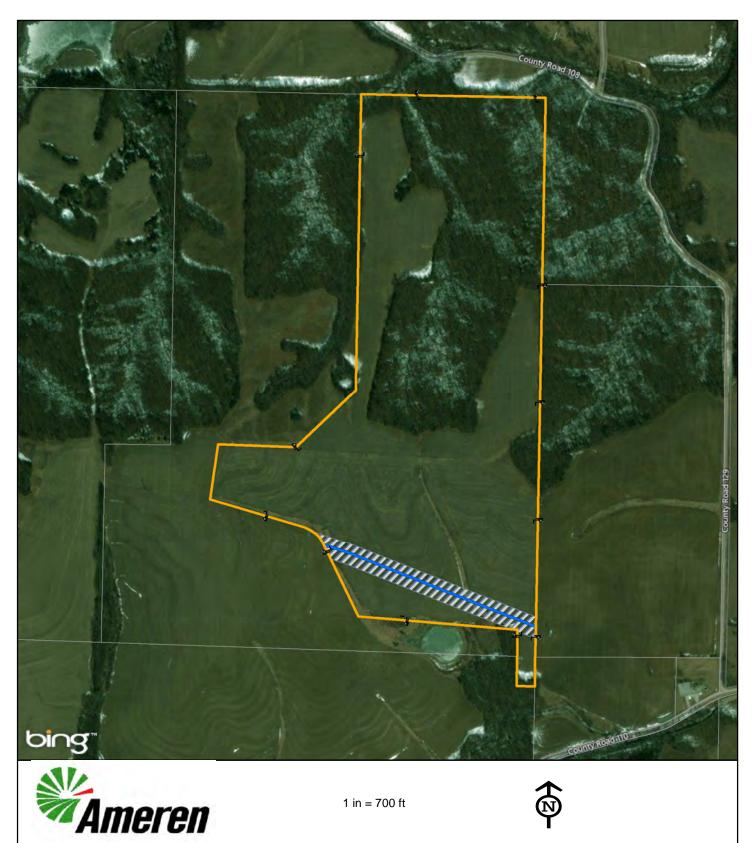
Provided for general discussion purposes only. This is not a survey product. This should not be used for authoritative definition of legal boundary, or property title.

Tract No.: MO-MA-611.000

Sheryl Ann Bevill-Stratton Trust

Exhibit B-55

Date Exported: Wednesday, December 20, 2017 3:21:35 PM







Property Boundary

Adjacent Property Boundaries

Provided for general discussion purposes only. This is not a survey product. This should not be used for authoritative definition of legal boundary, or property title. Tract No.:

MO-MA-612.000

Sheryl Ann Bevill-Stratton Trust

Exhibit B-56

Date Exported: Wednesday, December 20, 2017 3:21:59 PM





1 in = 700 ft



Legend

Proposed Transmission Line

Property Boundary Adjacent Property Boundaries

Proposed Easement

Provided for general discussion purposes only. This is not a survey product. This should not be used for authoritative definition of legal boundary, or property title.

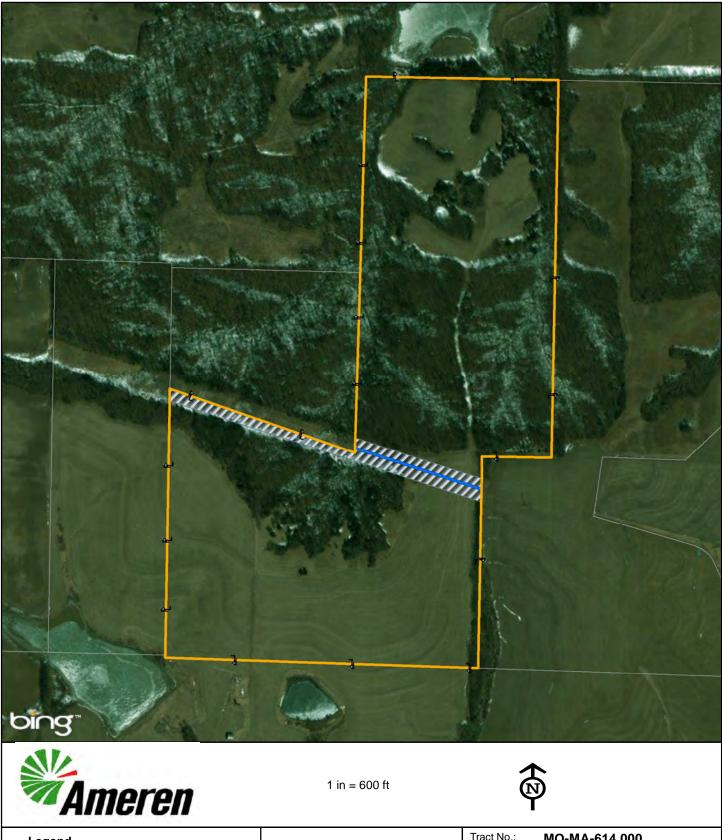
Tract No.:

MO-MA-613.000

Helen L. Booth

Exhibit B-57

Date Exported: Wednesday, December 20, 2017 3:22:18 PM





Legend

Proposed Transmission Line

Property Boundary

Adjacent Property Boundaries Proposed Easement

Provided for general discussion purposes only. This is not a survey product. This should not be used for authoritative definition of legal boundary, or property title.

Tract No .: MO-MA-614.000

Thunderbird Farms, Inc.

Exhibit B-58

Date Exported: Wednesday, December 20, 2017 3:22:27 PM



Date Exported: Wednesday, December 20, 2017 3:22:44 PM

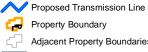




1 in = 400 ft



Legend



Property Boundary

Adjacent Property Boundaries

Proposed Easement

Provided for general discussion purposes only. This is not a survey product. This should not be used for authoritative definition of legal boundary, or property title.

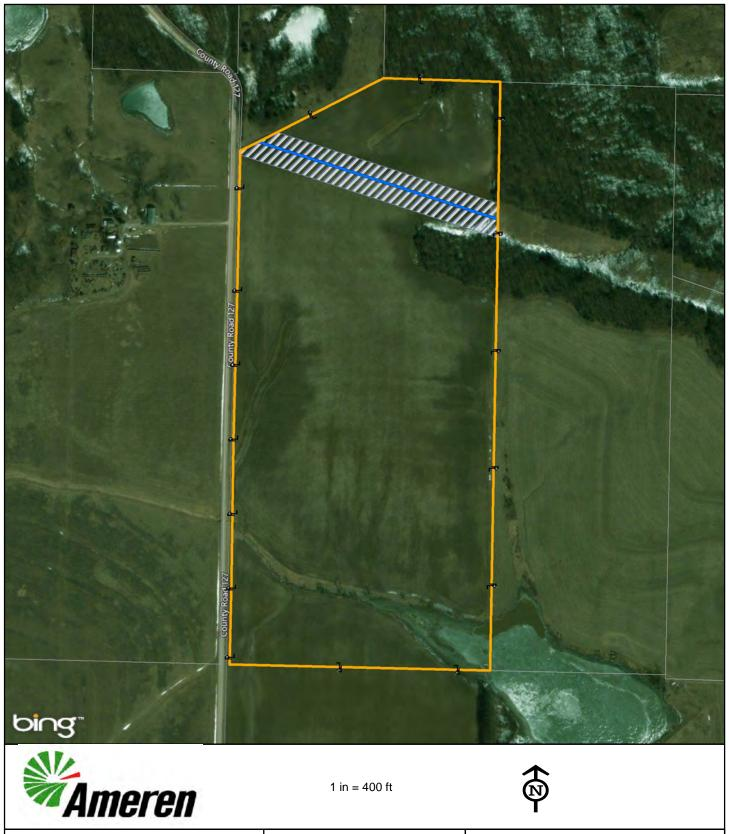
Tract No .:

MO-MA-616.000

Thunderbird Farms, Inc.

Exhibit B-60

Date Exported: Wednesday, December 20, 2017 3:23:19 PM



Legend

-

Proposed Transmission Line

Property Boundary

Adjacent Property Boundaries

Provided for general discussion purposes only. This is not a survey product. This should not be used for authoritative definition of legal boundary, or property title.

Tract No.:

MO-MA-617.000

The Co-Ordination Group Inc. Employees Pension Trust

Exhibit B-61

Date Exported: Wednesday, December 20, 2017 3:23:49 PM

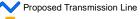




1 in = 300 ft



Legend



Property Boundary

Adjacent Property Boundaries Proposed Easement

Provided for general discussion purposes only. This is not a survey product. This should not be used for authoritative definition of legal boundary, or property title.

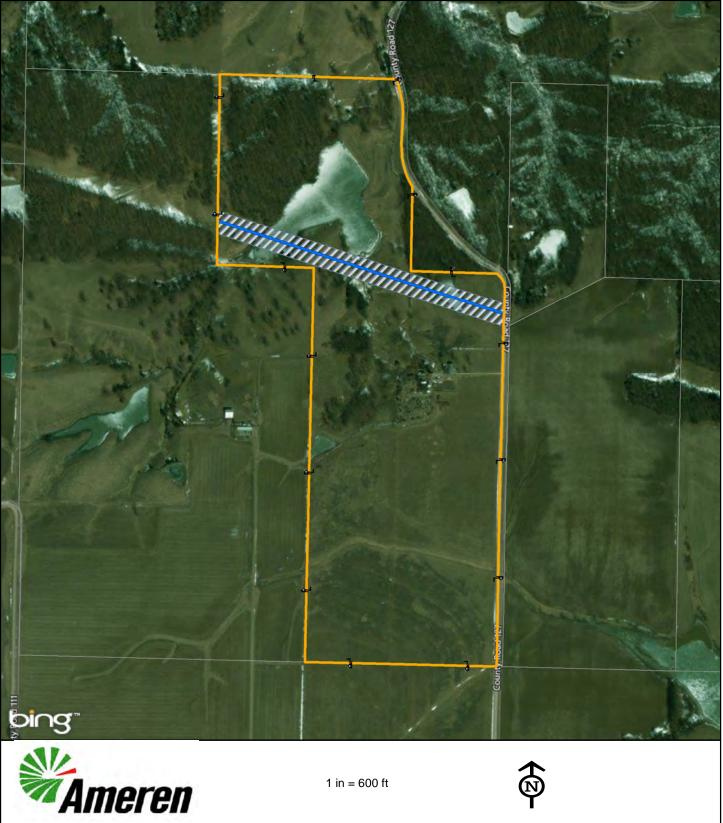
Tract No.:

MO-MA-618.000

Lawrence P. Adkins

Exhibit B-62

Date Exported: Wednesday, December 20, 2017 3:24:08 PM





1 in = 600 ft



Legend

Proposed Transmission Line

Property Boundary

Adjacent Property Boundaries Proposed Easement

Provided for general discussion purposes only. This is not a survey product. This should not be used for authoritative definition of legal boundary, or property title.

Tract No.:

MO-MA-619.000

James R. Miller

Exhibit B-63

Date Exported: Wednesday, December 20, 2017 3:24:43 PM



Legend



Property Boundary

Adjacent Property Boundaries Proposed Easement

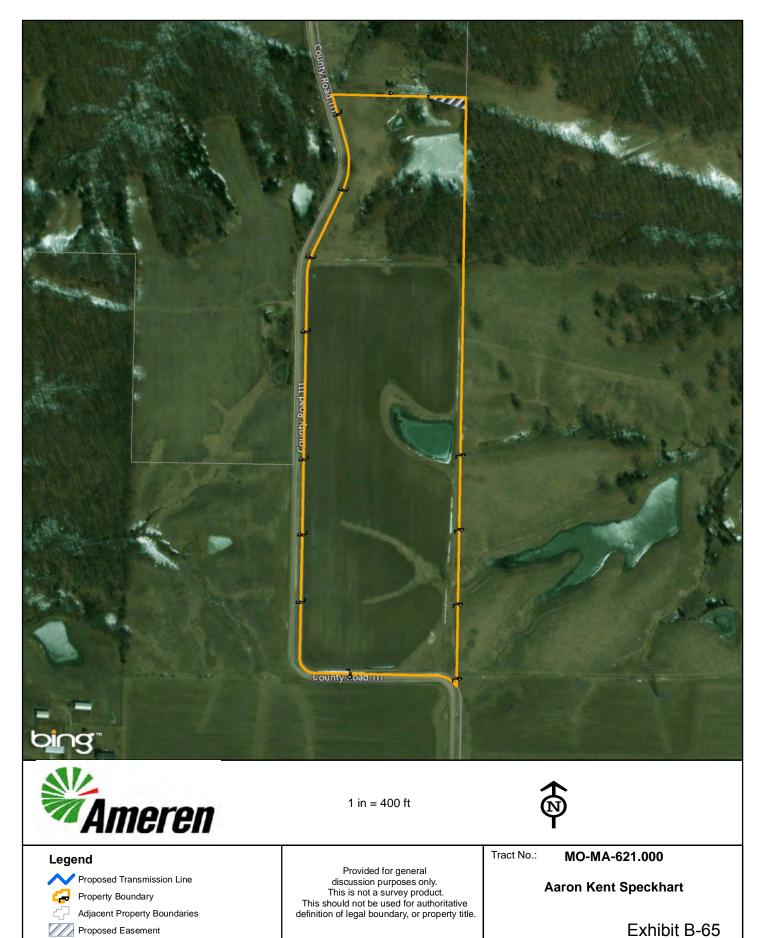
Provided for general discussion purposes only. This is not a survey product. This should not be used for authoritative definition of legal boundary, or property title.

Tract No.: MO-MA-620.000

Aaron Kent Speckhart

Exhibit B-64

Date Exported: Wednesday, December 20, 2017 3:24:56 PM



Date Exported: Wednesday, December 20, 2017 3:25:09 PM

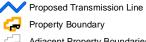




1 in = 300 ft



Legend



Property Boundary

Adjacent Property Boundaries

Proposed Easement

Provided for general discussion purposes only. This is not a survey product. This should not be used for authoritative definition of legal boundary, or property title.

Tract No.:

MO-MA-622.000

Ralph Edward Shaw and Janice Charlene Shaw Revocable Living Trust U/T/A dated July 10, 1995 Exhibit B-66

Date Exported: Wednesday, December 20, 2017 3:25:26 PM

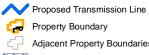




1 in = 600 ft



Legend



Property Boundary

Adjacent Property Boundaries Proposed Easement

Provided for general discussion purposes only. This is not a survey product. This should not be used for authoritative definition of legal boundary, or property title.

Tract No.:

MO-MA-623.000

Patrick Gerveler

Exhibit B-67

Date Exported: Wednesday, December 20, 2017 3:25:40 PM

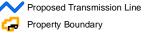




1 in = 400 ft



Legend



Property Boundary

Adjacent Property Boundaries Proposed Easement

Provided for general discussion purposes only. This is not a survey product. This should not be used for authoritative definition of legal boundary, or property title.

Tract No.:

MO-MA-624.000

Lee A. Corey

Exhibit B-68

Date Exported: Wednesday, December 20, 2017 3:25:54 PM





1 in = 600 ft



Legend

Proposed Transmission Line

Property Boundary Adjacent Property Boundaries

Proposed Easement

Provided for general discussion purposes only. This is not a survey product. This should not be used for authoritative definition of legal boundary, or property title.

Tract No.:

MO-MA-625.000

Norman E. Wenneker

Exhibit B-69

Date Exported: Wednesday, December 20, 2017 3:26:15 PM





1 in = 600 ft



Legend

Proposed Transmission Line

Property Boundary

Adjacent Property Boundaries Proposed Easement

Provided for general discussion purposes only. This is not a survey product. This should not be used for authoritative definition of legal boundary, or property title.

Tract No.:

MO-MA-626.000

Robert Allen Suess

Exhibit B-70

Date Exported: Wednesday, December 20, 2017 3:26:28 PM





1 in = 800 ft



Legend

Proposed Transmission Line

Property Boundary

Adjacent Property Boundaries

Provided for general discussion purposes only. This is not a survey product. This should not be used for authoritative definition of legal boundary, or property title.

Tract No.:

MO-MA-627.000

The Anthony I. Guarino and Florence M. Guarino Revocable Living Trust, under Trust instrument dated January 12, 1994

Exhibit B-71

Date Exported: Thursday, December 21, 2017 9:31:41 AM

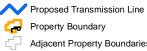




1 in = 500 ft



Legend



Property Boundary

Adjacent Property Boundaries

Proposed Easement

Provided for general discussion purposes only. This is not a survey product. This should not be used for authoritative definition of legal boundary, or property title.

Tract No.:

MO-MA-628.000

Timothy G. Bridgman

Exhibit B-72

Date Exported: Wednesday, December 20, 2017 3:27:00 PM





1 in = 600 ft



Legend

Proposed Transmission Line

Property Boundary Adjacent Property Boundaries

Proposed Easement

Provided for general discussion purposes only. This is not a survey product. This should not be used for authoritative definition of legal boundary, or property title.

Tract No.:

MO-MA-629.000

Timothy G. Bridgman

Exhibit B-73

Date Exported: Wednesday, December 20, 2017 3:27:33 PM





1 in = 600 ft



Legend



Property Boundary

Adjacent Property Boundaries

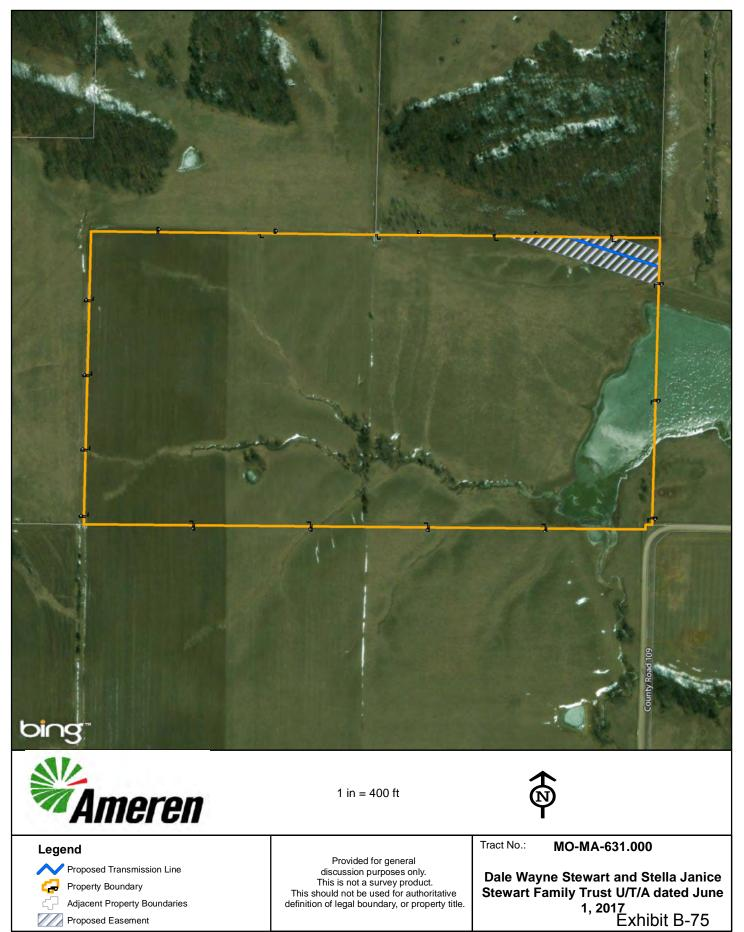
Proposed Easement

Provided for general discussion purposes only. This is not a survey product. This should not be used for authoritative definition of legal boundary, or property title. Tract No.: MC

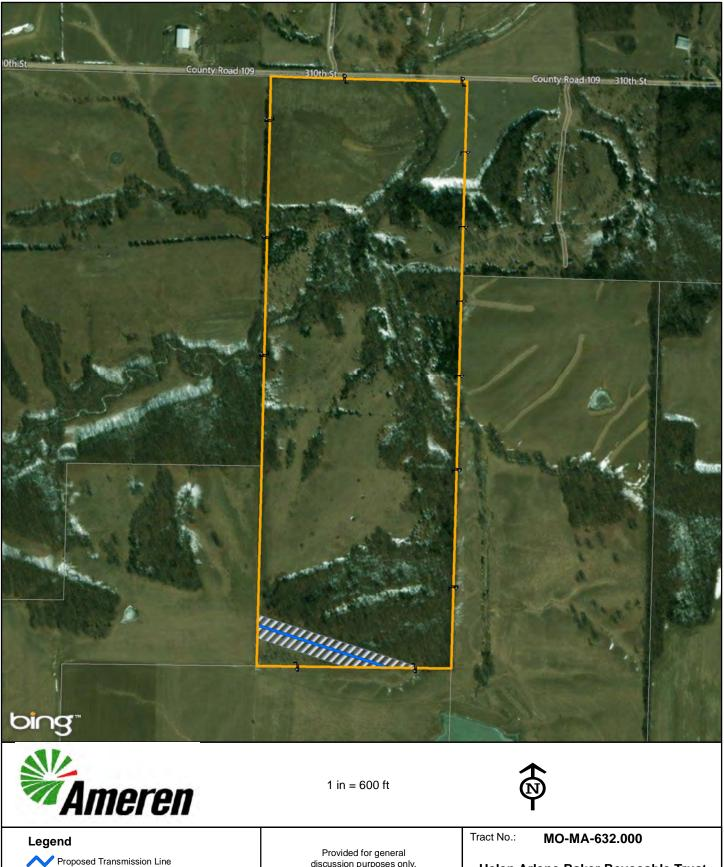
MO-MA-630.000

Dale Wayne Stewart and Stella Janice Stewart Family Trust U/T/A dated June 1, 2017 Exhibit B-74

Date Exported: Wednesday, December 20, 2017 3:27:46 PM



Date Exported: Wednesday, December 20, 2017 3:28:01 PM



Provided for general discussion purposes only. This is not a survey product. This should not be used for authoritative definition of legal boundary, or property title.

Property Boundary

Proposed Easement

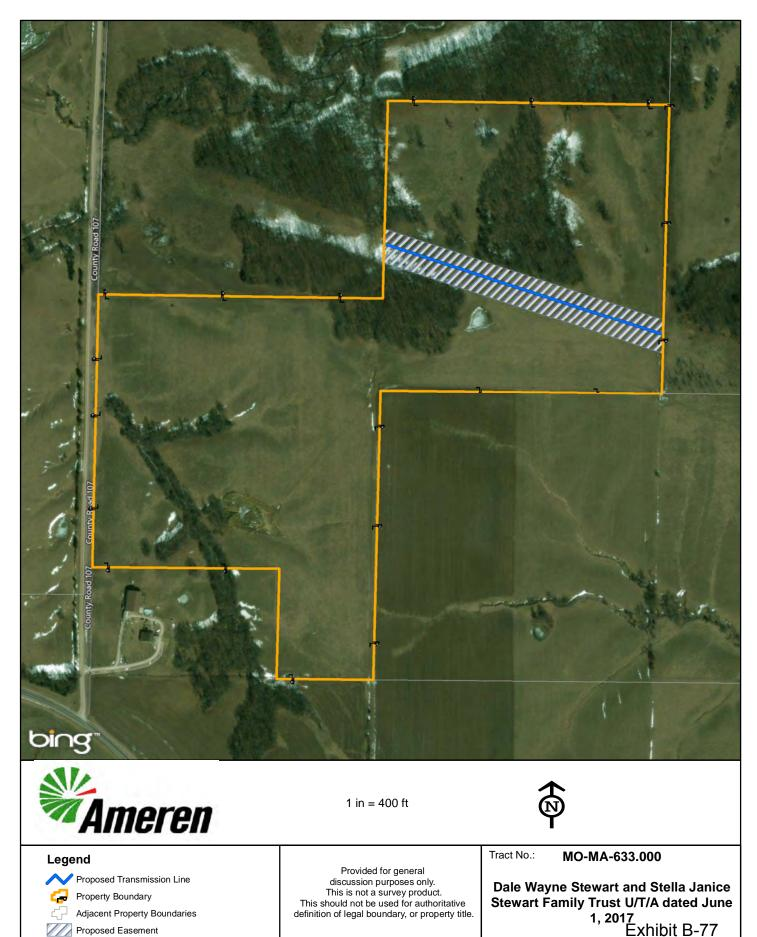
Adjacent Property Boundaries

Exhibit B-76

Date Exported: Wednesday, December 20, 2017 3:28:22 PM

Helen Arlene Baker Revocable Trust

dated November 1, 2007



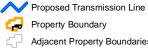




1 in = 600 ft



Legend



Property Boundary

Adjacent Property Boundaries Proposed Easement

Provided for general discussion purposes only. This is not a survey product. This should not be used for authoritative definition of legal boundary, or property title. Tract No.:

MO-MA-634.000

The Revocable Living Trust of W. Gladys Schleiermacher of even date herewith Exhibit B-78

Date Exported: Wednesday, December 20, 2017 3:28:51 PM

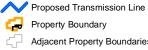




1 in = 900 ft



Legend



Property Boundary

Adjacent Property Boundaries

Proposed Easement

Provided for general discussion purposes only. This is not a survey product. This should not be used for authoritative definition of legal boundary, or property title.

Tract No.:

MO-MA-635.000

Francis and Pauline Dawson Trust f/b/o Dennis Dawson dated December 6, 201<u>2</u> Exhibit B-79

Date Exported: Wednesday, December 20, 2017 3:29:01 PM







1 in = 400 ft



Legend

-

Proposed Transmission Line

Property Boundary

Adjacent Property Boundaries

Provided for general discussion purposes only. This is not a survey product. This should not be used for authoritative definition of legal boundary, or property title. Tract No.:

MO-MA-637.000

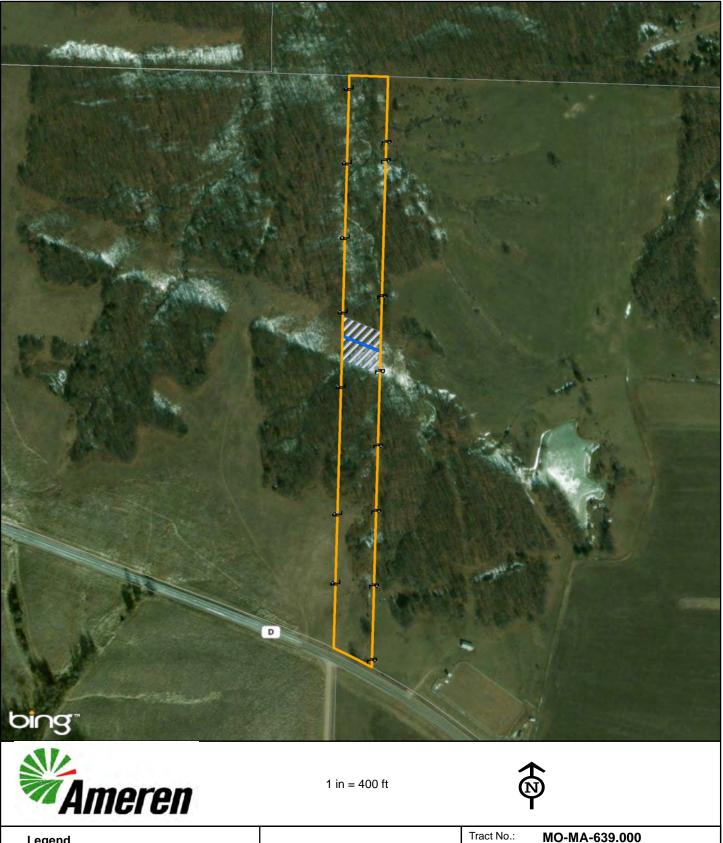
Trust Agreement of George F. Longacre and Elaine A. Longacre, dated December 6, 2013 Exhibit B-81

Date Exported: Wednesday, December 20, 2017 3:29:41 PM



LATIDIL D-02

Date Exported: Wednesday, December 20, 2017 3:30:00 PM



Legend

Proposed Transmission Line

Property Boundary

Adjacent Property Boundaries Proposed Easement

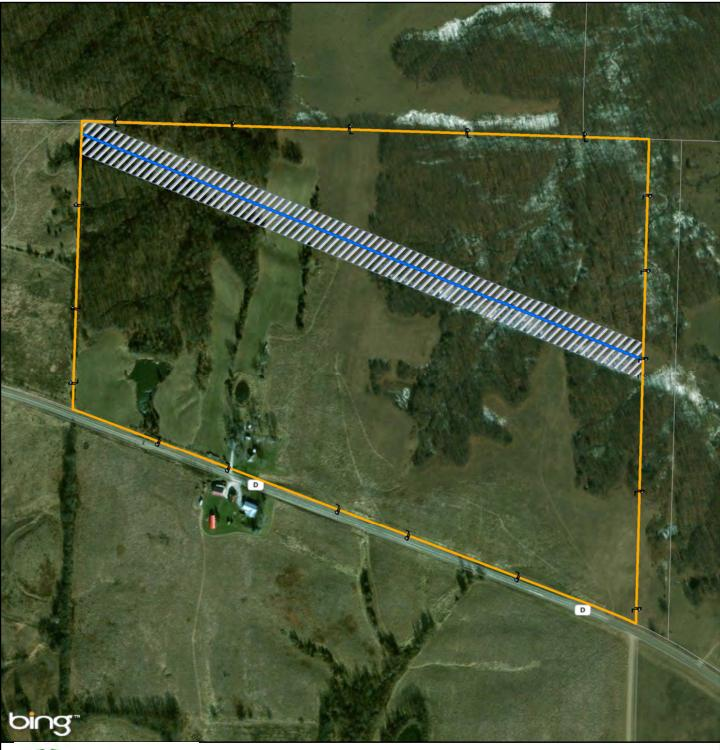
Provided for general discussion purposes only. This is not a survey product. This should not be used for authoritative definition of legal boundary, or property title.

Tract No.: MO-MA-639.000

Helen Arlene Baker

Exhibit B-83

Date Exported: Wednesday, December 20, 2017 3:30:13 PM

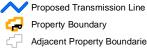




1 in = 400 ft



Legend



Property Boundary

Adjacent Property Boundaries

Proposed Easement

Provided for general discussion purposes only. This is not a survey product. This should not be used for authoritative definition of legal boundary, or property title. Tract No.:

MO-MA-640.000

Helen Arlene Baker Revocable Trust dated November 1, 2007

Exhibit B-84

Date Exported: Wednesday, December 20, 2017 3:30:24 PM





1 in = 300 ft



Legend

Proposed Transmission Line

Property Boundary

Adjacent Property Boundaries Proposed Easement

Provided for general discussion purposes only. This is not a survey product. This should not be used for authoritative definition of legal boundary, or property title.

Tract No.:

MO-MA-641.000

Richarde E. Atlgilbers II

Exhibit B-85

Date Exported: Wednesday, December 20, 2017 3:30:36 PM

Lewis County, MO





1 in = 700 ft



Legend

Proposed Transmission Line

Property Boundary

Adjacent Property Boundaries Proposed Easement

Provided for general discussion purposes only. This is not a survey product. This should not be used for authoritative definition of legal boundary, or property title.

Tract No.:

MO-LE-600.000

Beverly A. Daggs

Exhibit B-86

Date Exported: Wednesday, December 20, 2017 2:51:12 PM





1 in = 200 ft



Legend

Proposed Transmission Line -

Property Boundary

Adjacent Property Boundaries Proposed Easement

Provided for general discussion purposes only. This is not a survey product. This should not be used for authoritative definition of legal boundary, or property title.

Tract No.:

MO-LE-601.000

Beverly A. Daggs

Exhibit B-87

Date Exported: Wednesday, December 20, 2017 2:51:40 PM



Legend

Proposed Transmission Line -

Property Boundary

Adjacent Property Boundaries Proposed Easement

Provided for general discussion purposes only. This is not a survey product. This should not be used for authoritative definition of legal boundary, or property title.

MO-LE-602.000

Ned E. Daggs

Exhibit B-88

Date Exported: Wednesday, December 20, 2017 2:52:18 PM





1 in = 400 ft



Legend

Proposed Transmission Line

Property Boundary Adjacent Property Boundaries

Proposed Easement

Provided for general discussion purposes only. This is not a survey product. This should not be used for authoritative definition of legal boundary, or property title. Tract No.:

MO-LE-603.000

Lisa Henderson

Exhibit B-89

Date Exported: Wednesday, December 20, 2017 2:52:42 PM

Lewis County, MO



Proposed Transmission Line
Property Boundary
Adjacent Property Boundaries

Proposed Easement

Provided for general discussion purposes only. This is not a survey product. This should not be used for authoritative definition of legal boundary, or property title.

David Lyle Stone

Exhibit B-90

Date Exported: Wednesday, December 20, 2017 2:53:14 PM



Property Boundary -

Adjacent Property Boundaries Proposed Easement

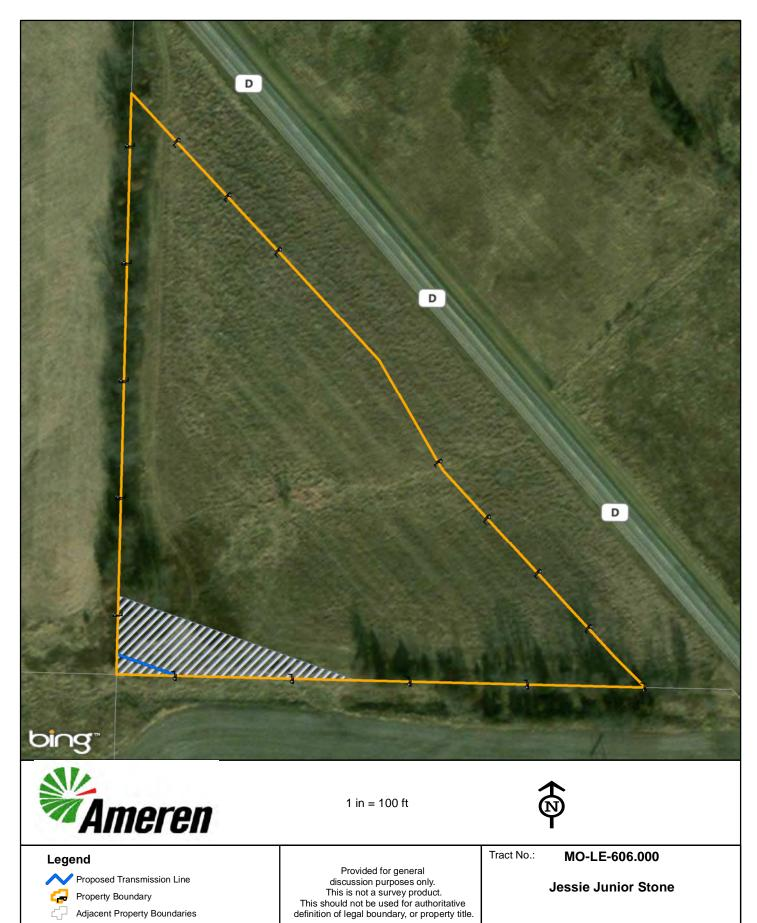
Provided for general discussion purposes only. This is not a survey product. This should not be used for authoritative definition of legal boundary, or property title.

Betty Lee Stone

Exhibit B-91

Date Exported: Wednesday, December 20, 2017 2:53:45 PM

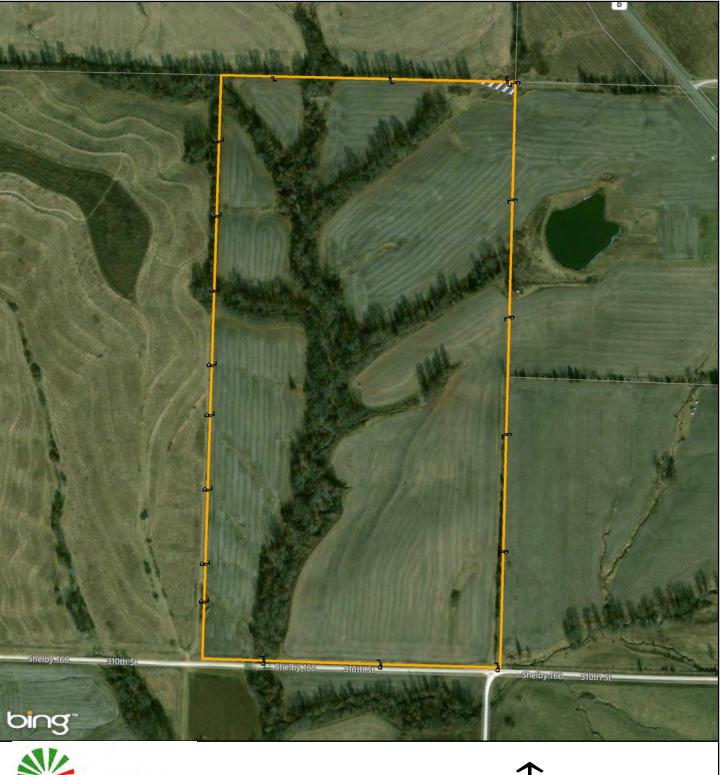
Lewis County, MO



Proposed Easement

Exhibit B-92

Date Exported: Wednesday, December 20, 2017 2:54:22 PM





1 in = 400 ft



Legend

Proposed Transmission Line -

Property Boundary

Adjacent Property Boundaries Proposed Easement

Provided for general discussion purposes only. This is not a survey product. This should not be used for authoritative definition of legal boundary, or property title.

Tract No.:

MO-LE-607.000

Jessie Junior Stone

Exhibit B-93

Date Exported: Wednesday, December 20, 2017 2:54:55 PM





1 in = 400 ft



Legend

Proposed Transmission Line -

Property Boundary

Adjacent Property Boundaries Proposed Easement

Provided for general discussion purposes only. This is not a survey product. This should not be used for authoritative definition of legal boundary, or property title. Tract No.:

MO-LE-608.000

RL Farm, LLC a Missouri limited liability company

Exhibit B-94

Date Exported: Wednesday, December 20, 2017 2:55:20 PM





1 in = 500 ft



Legend

Proposed Transmission Line -

Property Boundary Adjacent Property Boundaries

Proposed Easement

Provided for general discussion purposes only. This is not a survey product. This should not be used for authoritative definition of legal boundary, or property title. Tract No.:

MO-LE-609.000

Gary Craig Rife

Exhibit B-95

Date Exported: Wednesday, December 20, 2017 2:55:38 PM



Legend

Proposed Transmission Line

Property Boundary

Adjacent Property Boundaries Proposed Easement

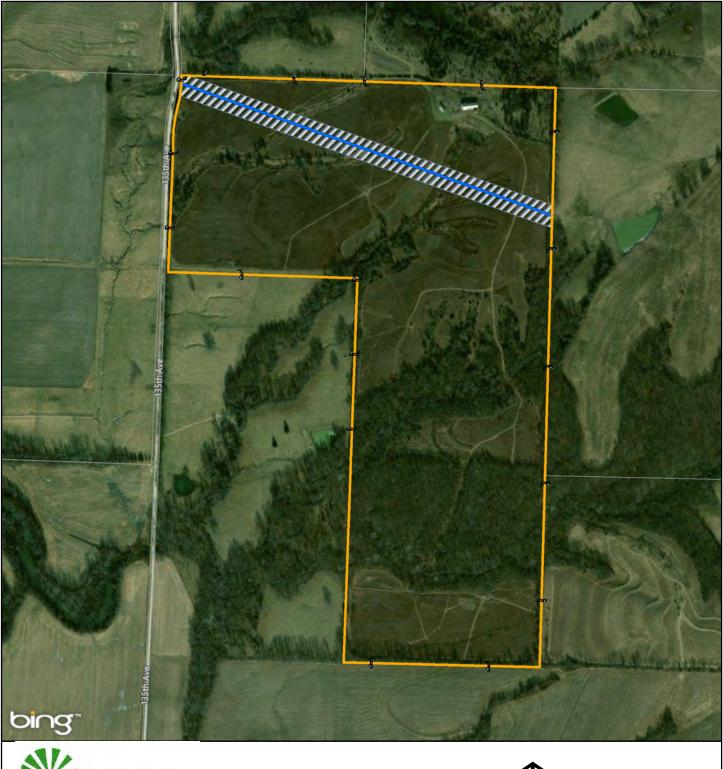
Provided for general discussion purposes only. This is not a survey product. This should not be used for authoritative definition of legal boundary, or property title. Tract No.:

MO-LE-610.000

Mary L. Knoche

Exhibit B-96

Date Exported: Wednesday, December 20, 2017 2:55:51 PM





1 in = 700 ft



Legend

Proposed Transmission Line Property Boundary -

Adjacent Property Boundaries

Proposed Easement

Provided for general discussion purposes only. This is not a survey product. This should not be used for authoritative definition of legal boundary, or property title. Tract No.:

MO-LE-611.000

Larry G. Markley

Exhibit B-97

Date Exported: Wednesday, December 20, 2017 2:56:13 PM

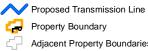




1 in = 300 ft



Legend



Property Boundary

Adjacent Property Boundaries

Proposed Easement

Provided for general discussion purposes only. This is not a survey product. This should not be used for authoritative definition of legal boundary, or property title.

Tract No.:

MO-LE-612.000

Keith R. Whitlatch

Exhibit B-98

Date Exported: Wednesday, December 20, 2017 2:56:38 PM





1 in = 500 ft



Legend

Proposed Transmission Line -

Property Boundary

Adjacent Property Boundaries Proposed Easement

Provided for general discussion purposes only. This is not a survey product. This should not be used for authoritative definition of legal boundary, or property title.

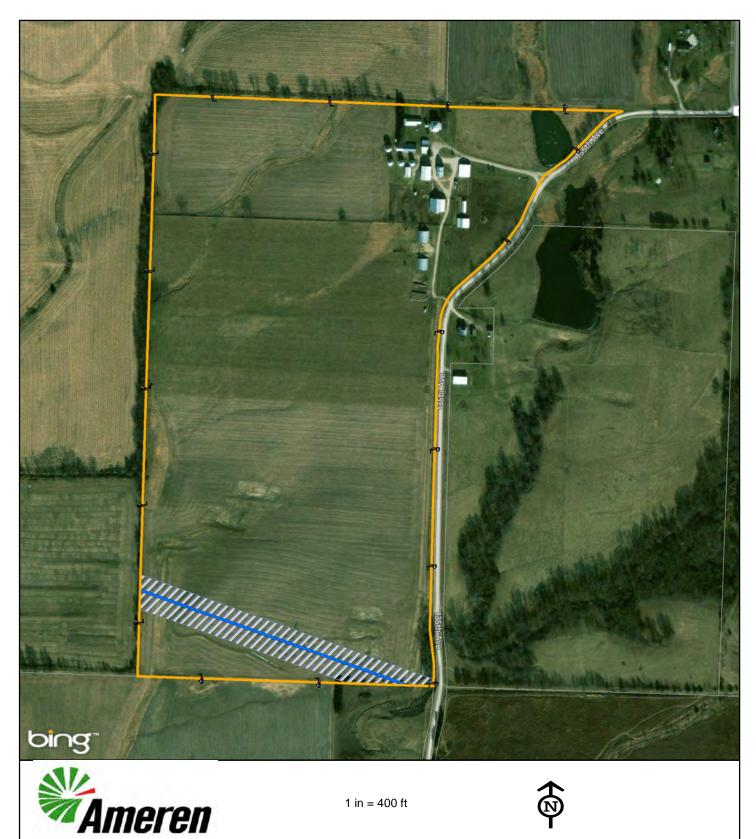
Tract No.:

MO-LE-613.000

Keith R. Whitlatch

Exhibit B-99

Date Exported: Wednesday, December 20, 2017 2:56:54 PM





-



Property Boundary

Adjacent Property Boundaries

Provided for general discussion purposes only. This is not a survey product. This should not be used for authoritative definition of legal boundary, or property title. Tract No.:

.: MO-LE-614.000

Keith R. Whitlatch

Exhibit B-100

Date Exported: Wednesday, December 20, 2017 2:57:15 PM